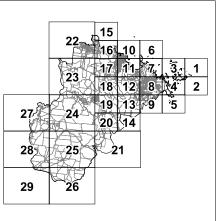


Map 1


Date: 18/04/2017

Approx Scale @ A3: 1: 100 000


1000 2000 3000 m 1000 Q



Overlay map - WW1 - 01







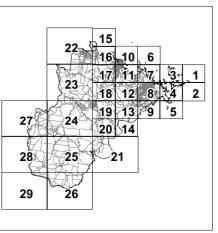
This data set is an extract from Queensland's digital cadastral
Database. Use of this data set may be approved with the written
Permission of the Director General, Department of Natural Resources
and Mines, 2014. 61 Merry Street, Brisbane, 4000, Queensland, Australia
*The State of Queensland (Dept. of Natural Resources and Mines, 2014.
No Liability accepted for any loss or damage that may arise from the use of
Orreliance of this data.
*State of Queensland (Department of Environment and Heritage Protection) 2014.
*State of Queensland (Department of Natural Resources and Mines) 2013

Мар 1

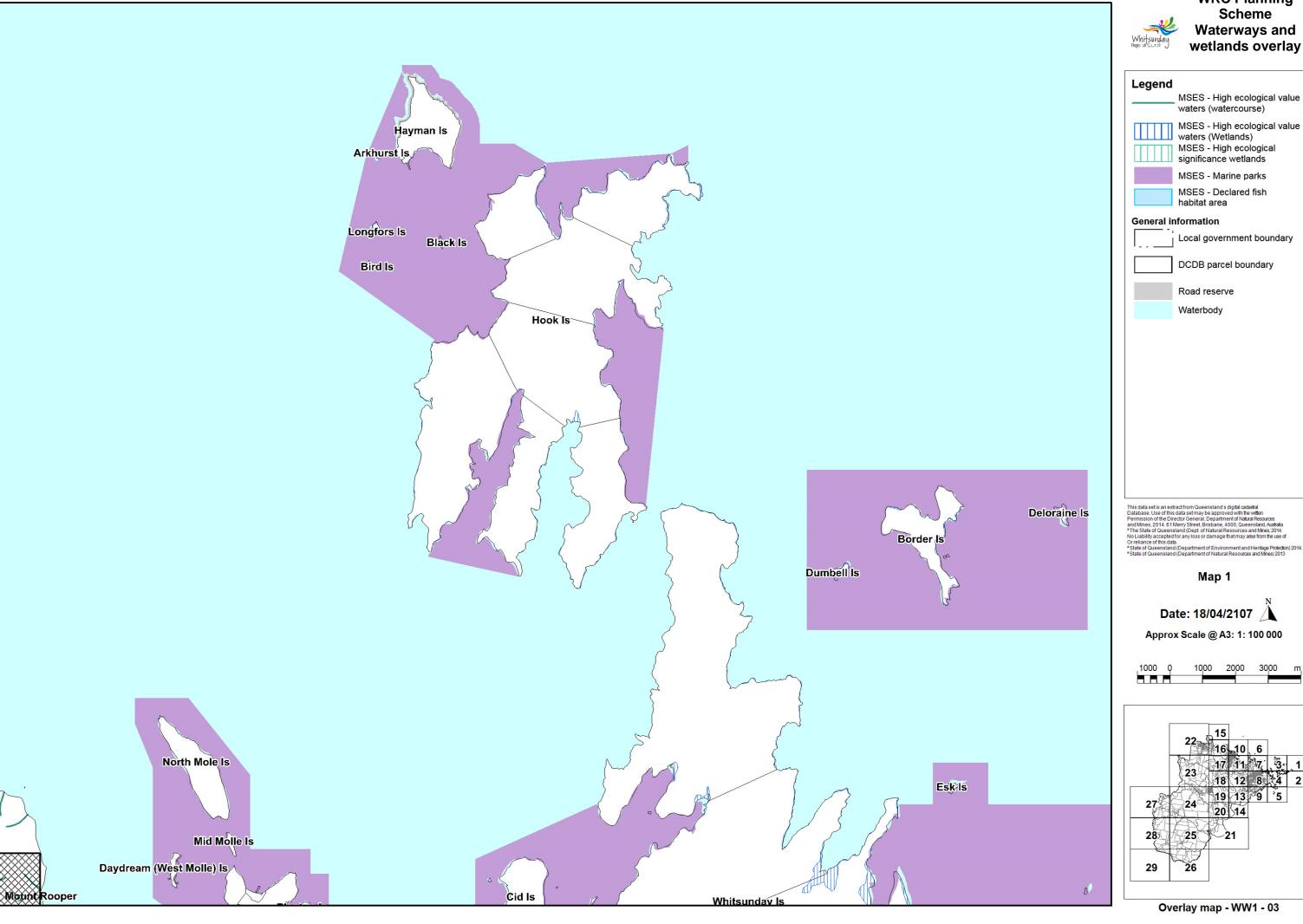
Date: 18/04/2017

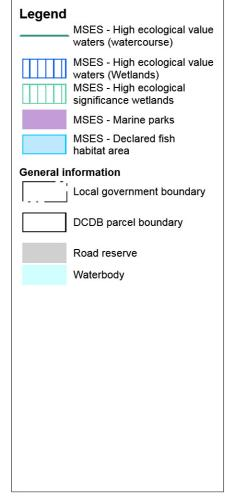
Approx Scale @ A3: 1: 100 000

1000 2000 3000 m ,1000 Q



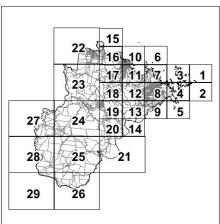
Overlay map - WW1 - 02

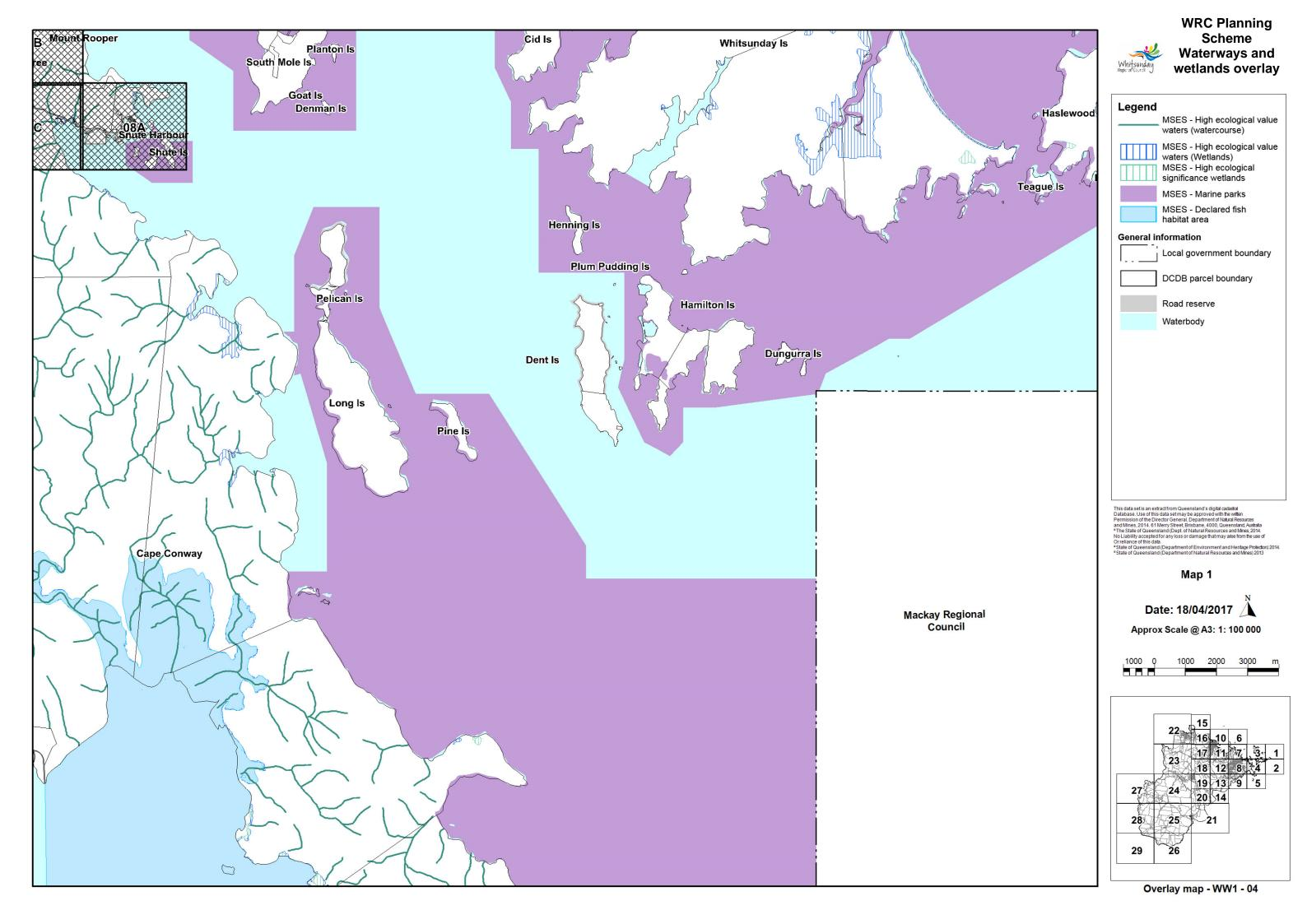


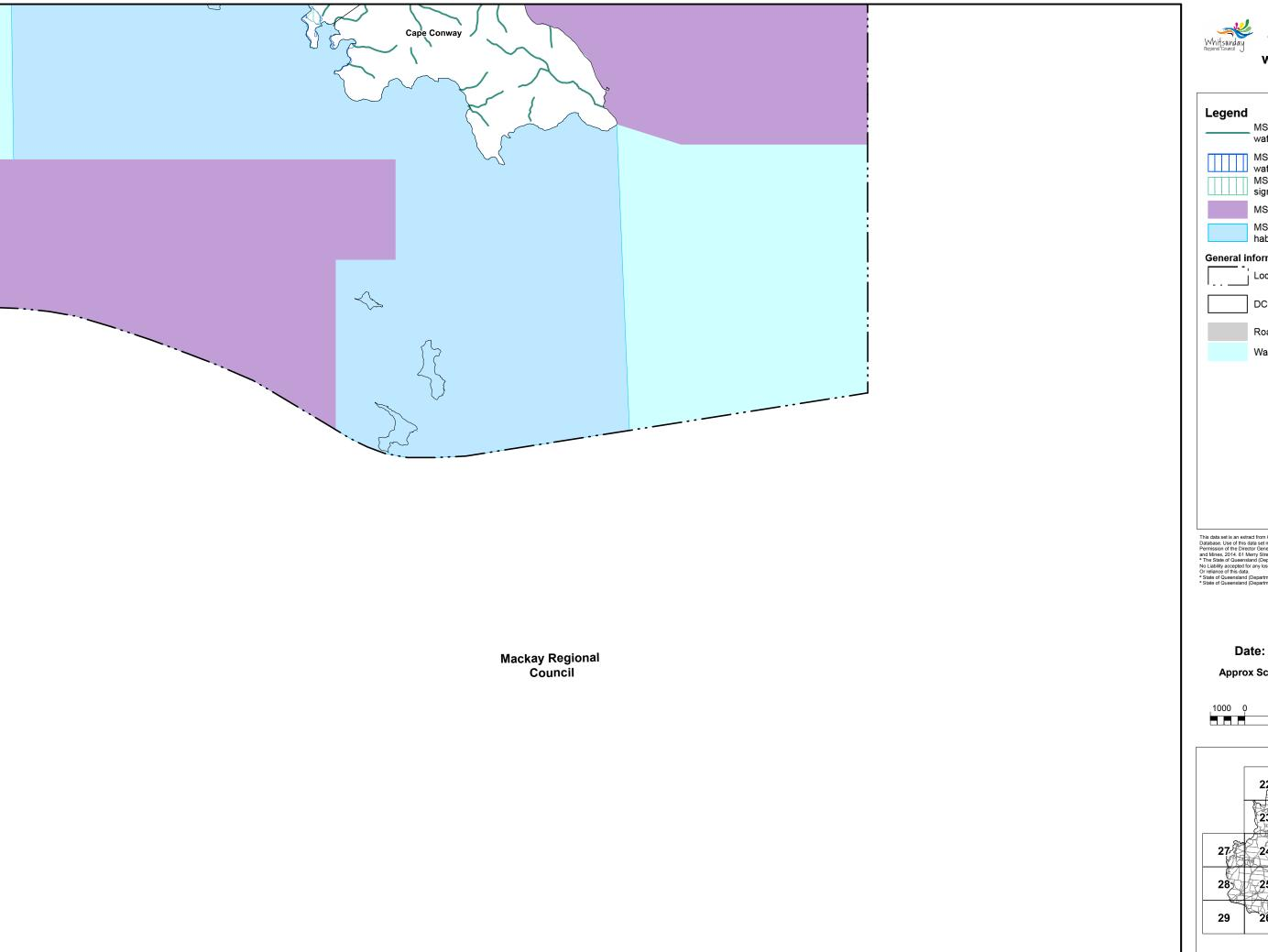


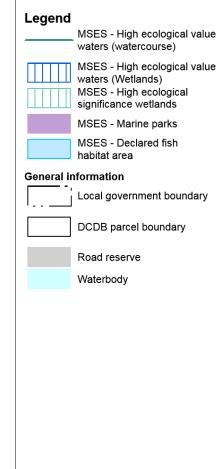
Date: 18/04/2107

1000 2000 3000 m



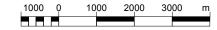


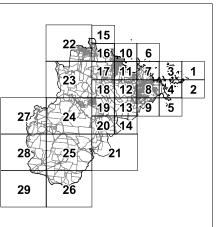





Map 1

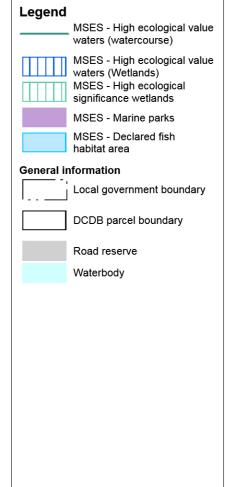
Date: 18/04/2017





Overlay map - WW1 - 05





This data set is an extract from Queenstand's digital cadastral Database. Use of this data set may be approved with the written Permission of the Director General, Department of Natural Resources and Mines, 2014. 61 Mery Street, Brisbane, 4000, Queensland, Australia *The State of Queensland (Dept. of Natural Resources and Mines, 2014. No Liability accepted for any loss or damage that may arise from the use of Orreliance of this data.

*State of Queensland (Department of Environment and Heritage Protection) 2014.

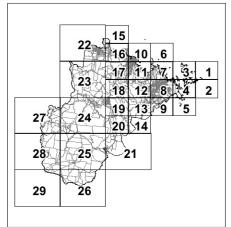
*State of Queensland (Department of Natural Resources and Mines) 2013.

Мар 1

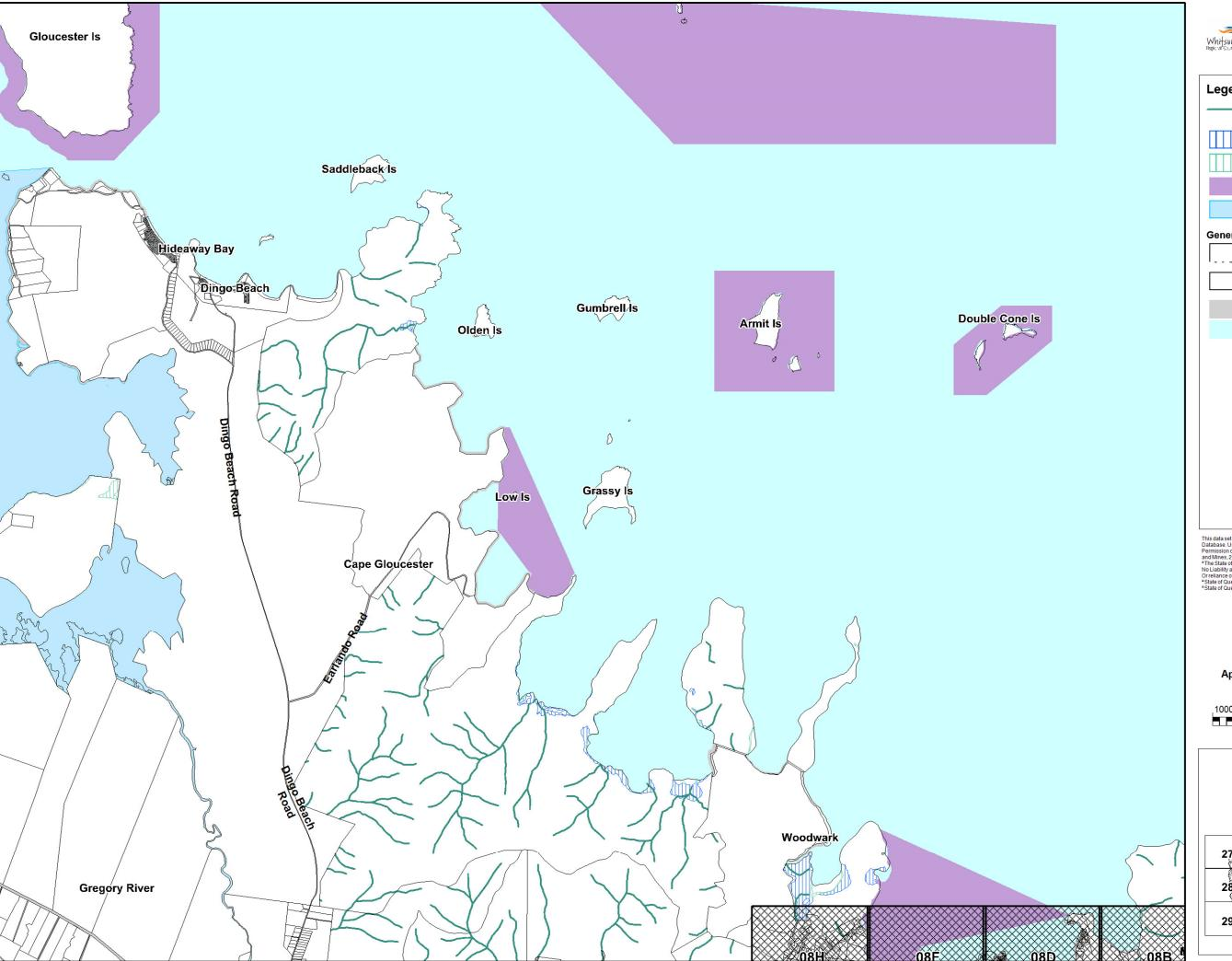
Date: 18/04/2017 🛕

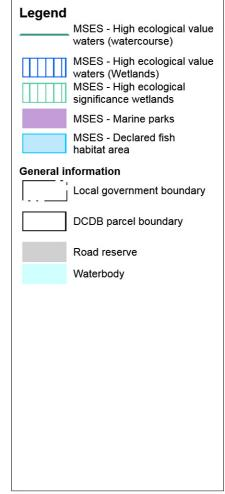
Approx Scale @ A3: 1: 100 000

,1000 Q 1000 2000 3000 m,



Overlay map - WW1 - 06



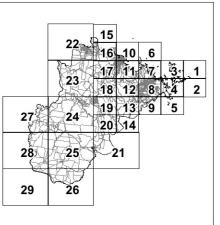


This data set is an extract from Queensland's digital cadastral
Database. Use of this data set may be approved with the written
Permission of the Director General, Department of Natural Resources
and Mines, 2014. 61 Merry Street, Brisbane, 4000, Queensland, Australia
*The State of Queensland (Dept. of Natural Resources and Mines, 2014.
No Liability accepted for any loss or damage that may arise from the use of
Or reliance of this data.
*State of Queensland (Department of Environment and Heritage Protection) 2014.
*State of Queensland (Department of Natural Resources and Mines) 2013

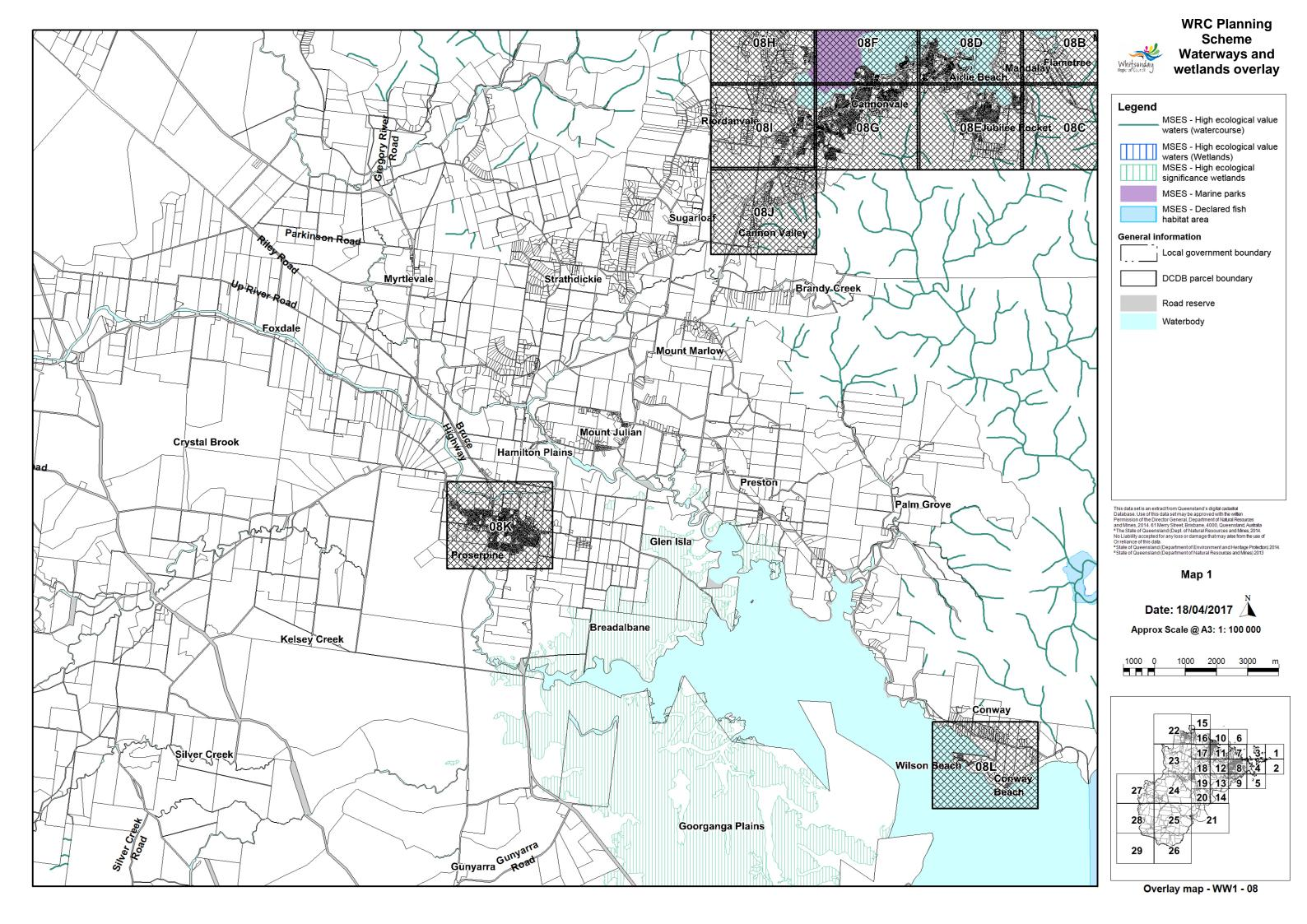
Map 1

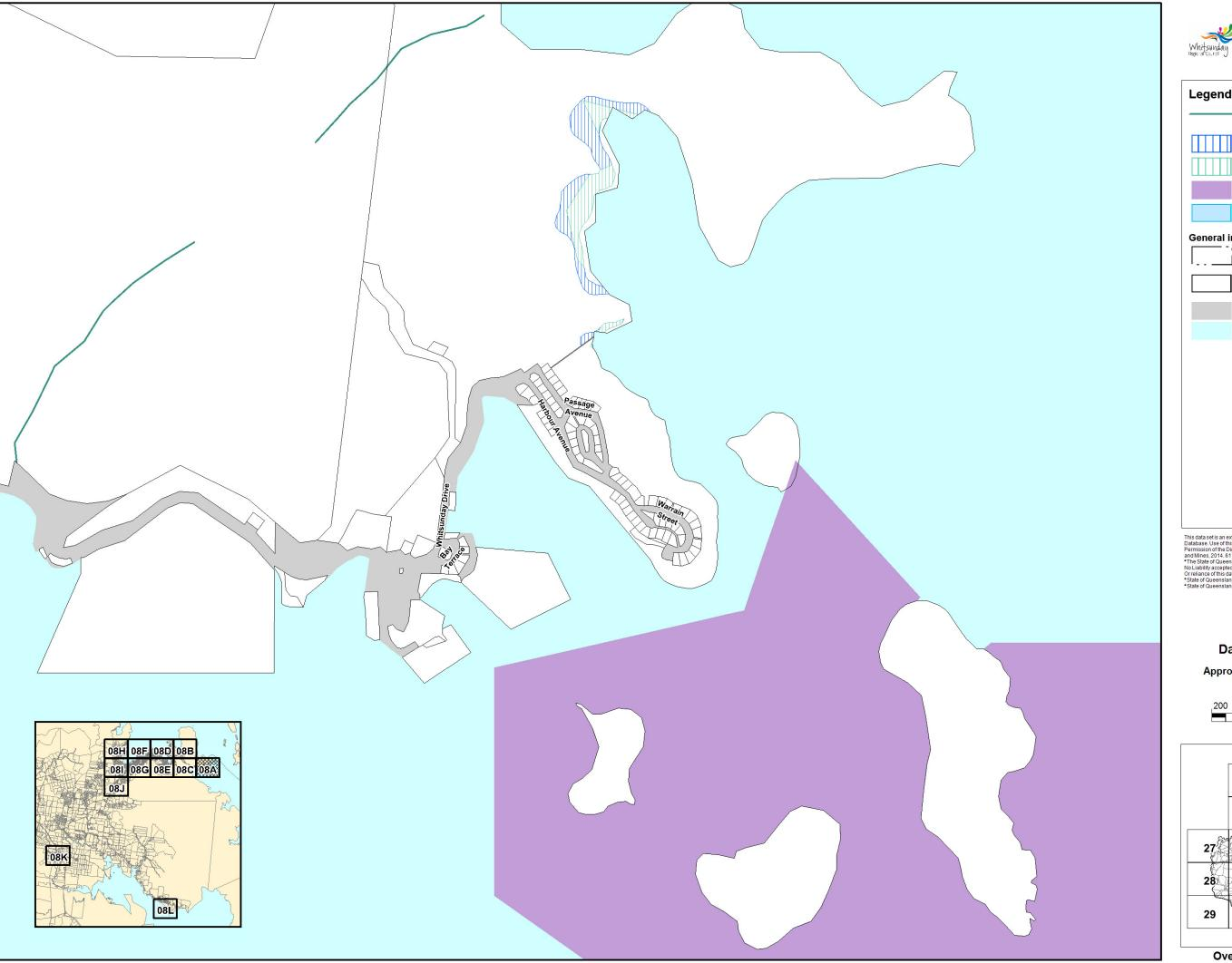
Date: 18/04/2017 Approx Scale @ A3: 1: 100 000

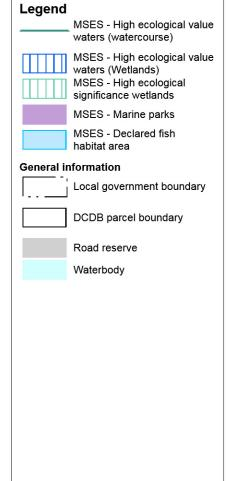
1000 2000 3000 m ,1000 Q



Overlay map - WW1 - 07



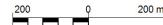


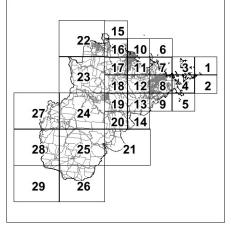


This data set is an extract from Queensland's digital cadastral
Database. Use of this data set may be approved with the written
Permission of the Director General, Department of Natural Resources
and Mines, 2014. 61 Merry Street, Brisbane, 4000, Queensland, Australia
"The State of Queensland (Dept. of Natural Resources and Mines, 2014.
No Liability accepted for any loss or damage that may arise from the use of
Or reliance of this data.
"State of Queensland (Department of Environment and Heritage Protection) 2014.
"State of Queensland (Department of Natural Resources and Mines) 2013

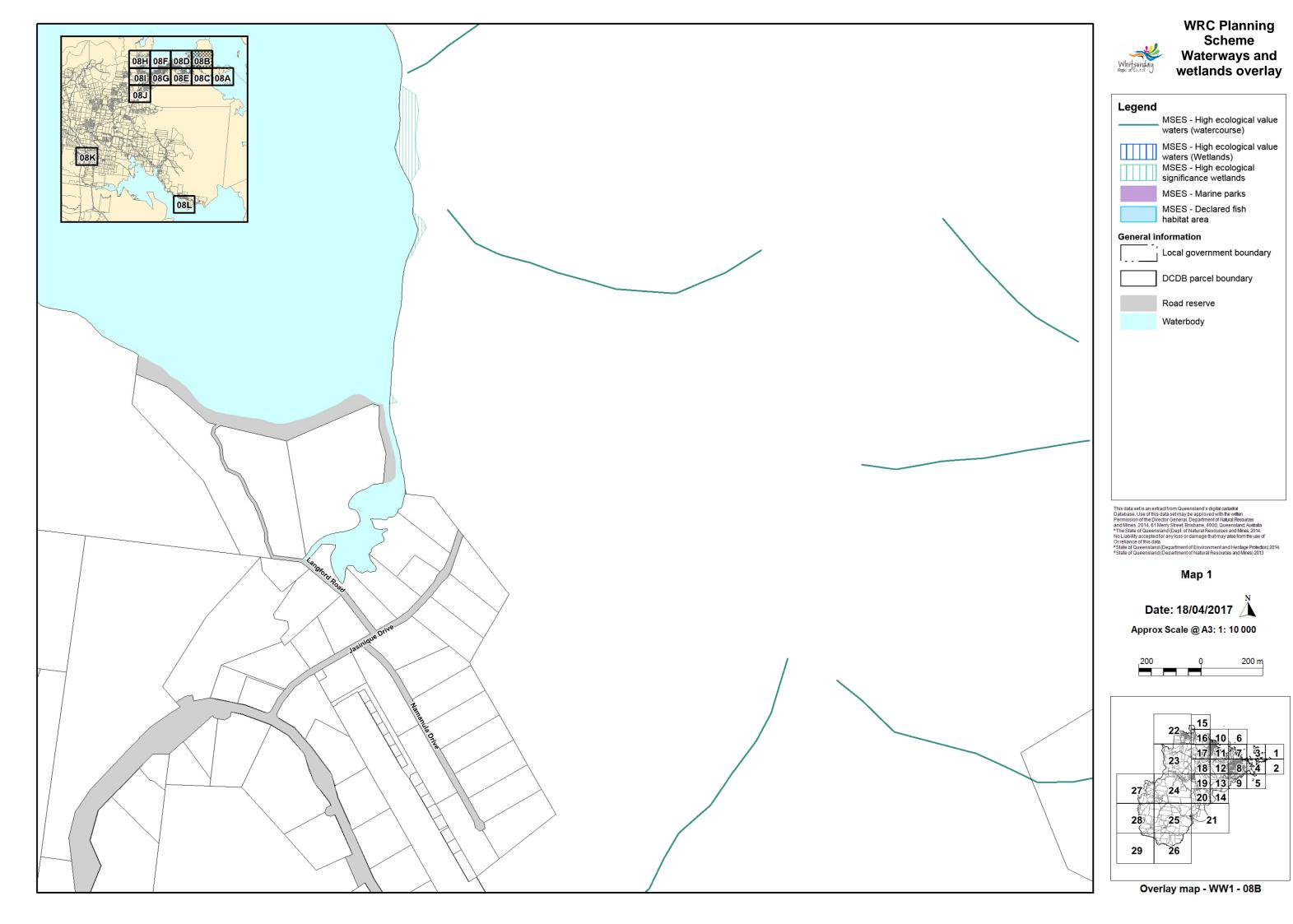
Map 1

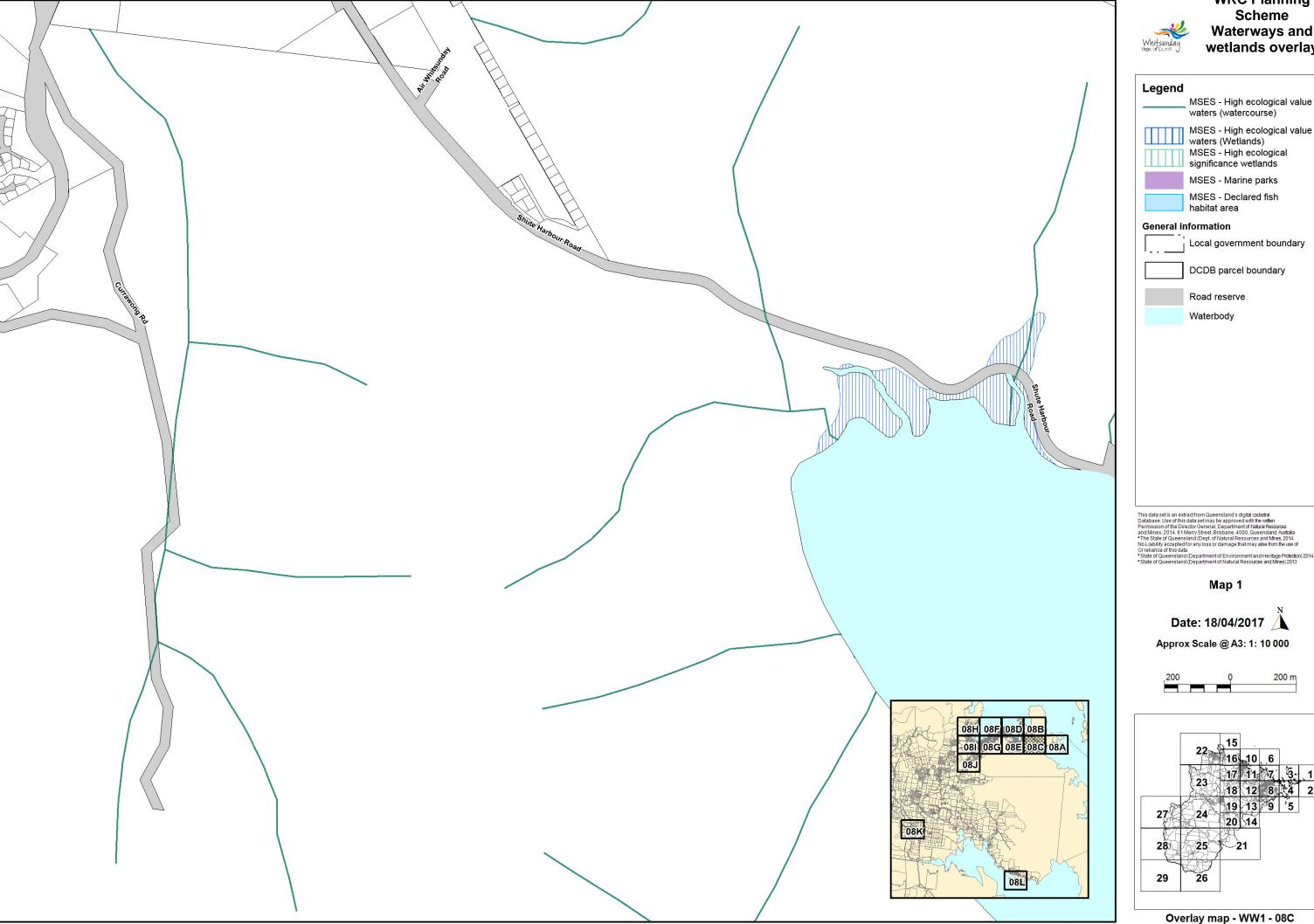
Date: 18/04/2017 🛝





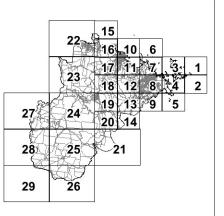
Overlay map - WW1 - 08A

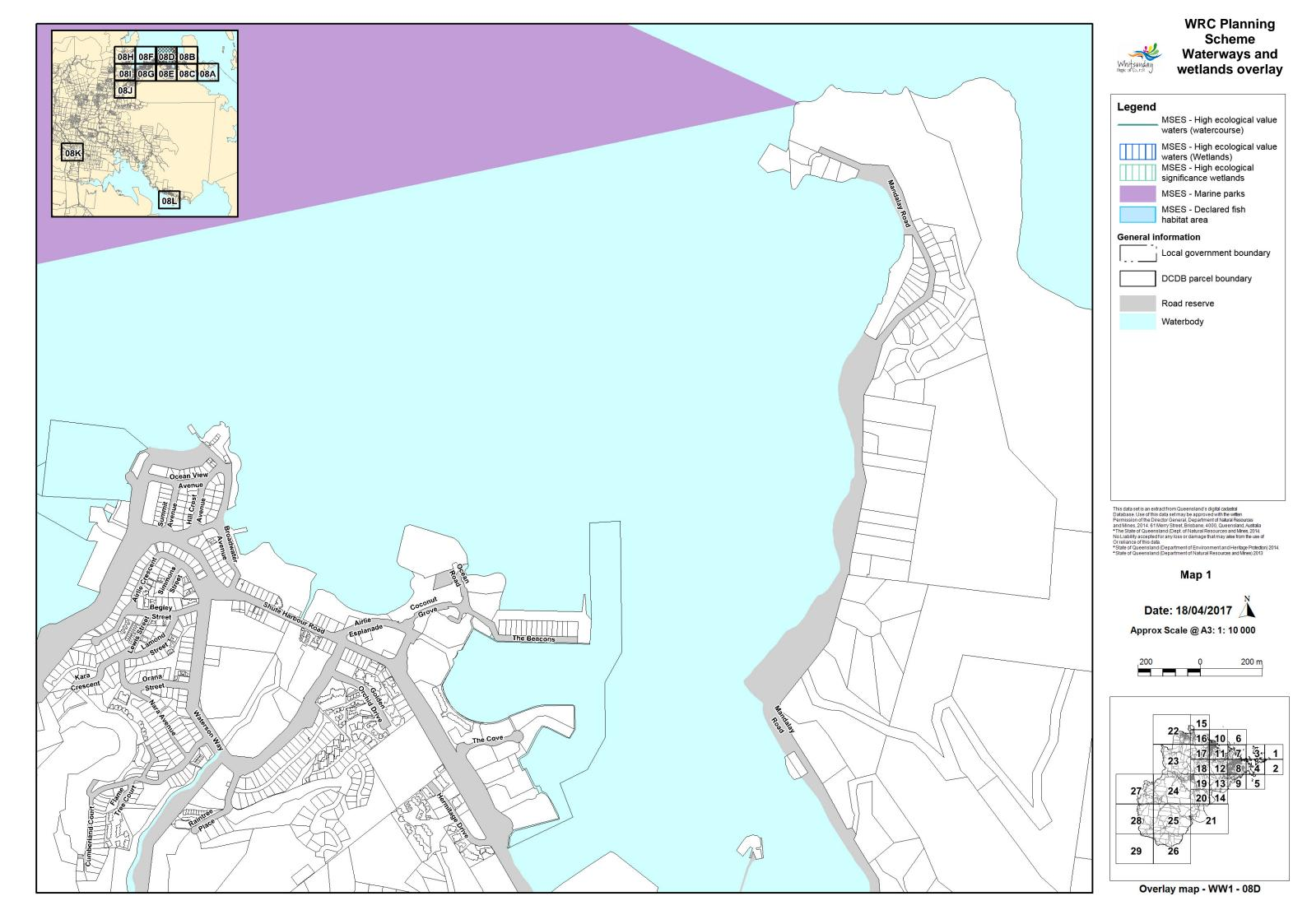


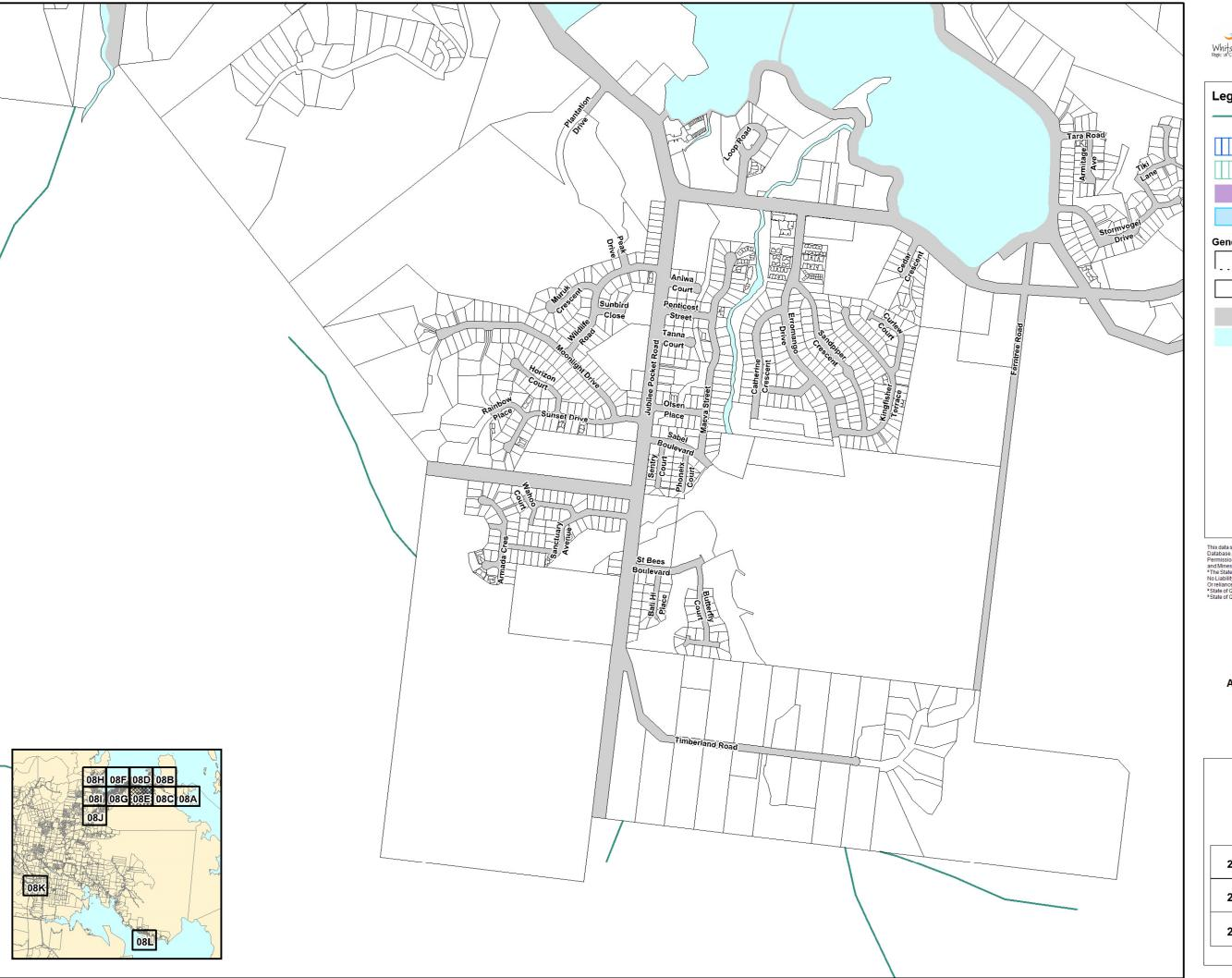


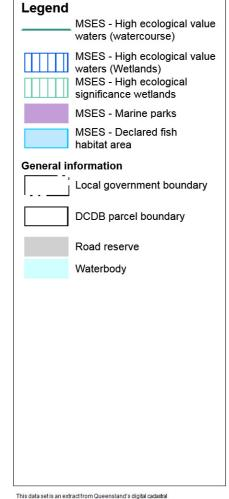
MSES - High ecological value waters (watercourse) MSES - High ecological value waters (Wetlands) MSES - High ecological significance wetlands MSES - Marine parks MSES - Declared fish

Local government boundary







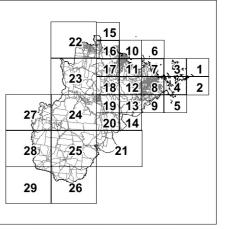


This data set is an extract from Queensland's digital cadastral
Database. Use of this data set may be approved with the written
Permission of the Director General, Department of Natural Resources
and Mines, 2014. 61 Meny Street, Brisbane, 4000, Queensland, Australia
*The State of Queensland (Dept. of Natural Resources and Mines, 2014.
No Liability accepted for any loss or damage that may arise from the use of
Or reliance of this data.
*State of Queensland (Department of Environment and Herritage Protection) 2014
*State of Queensland (Department of Natural Resources and Mines) 2013

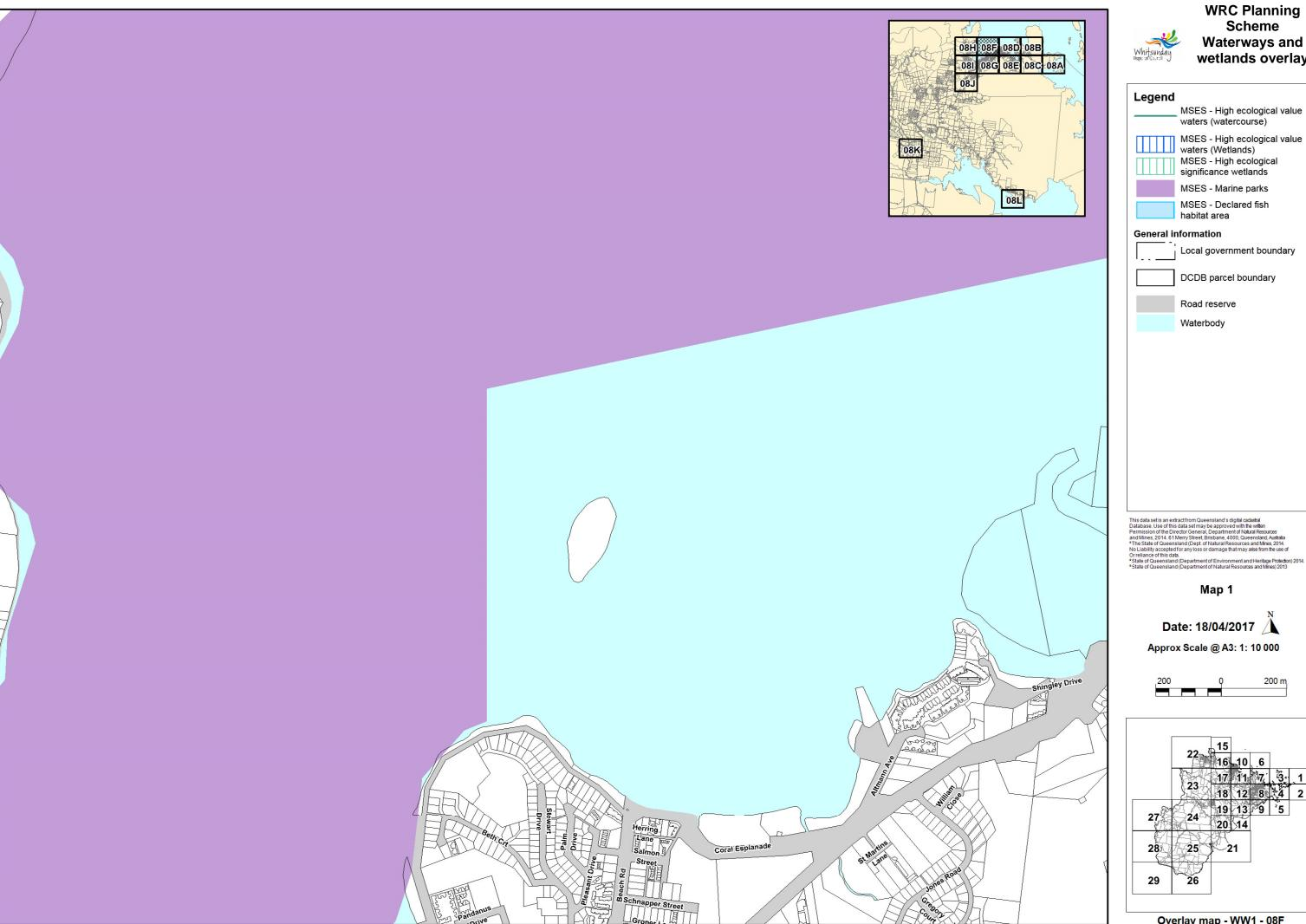
Map 1

Date: 18/04/2017





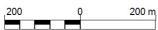
Overlay map - WW1 - 08E

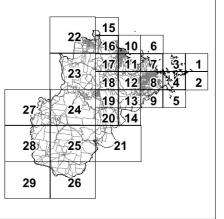


Waterways and wetlands overlay

MSES - High ecological value waters (watercourse) MSES - High ecological value waters (Wetlands) MSES - High ecological significance wetlands MSES - Marine parks MSES - Declared fish Local government boundary DCDB parcel boundary

Date: 18/04/2017





Overlay map - WW1 - 08F



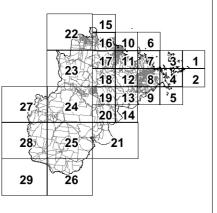
MSES - High ecological value waters (watercourse)

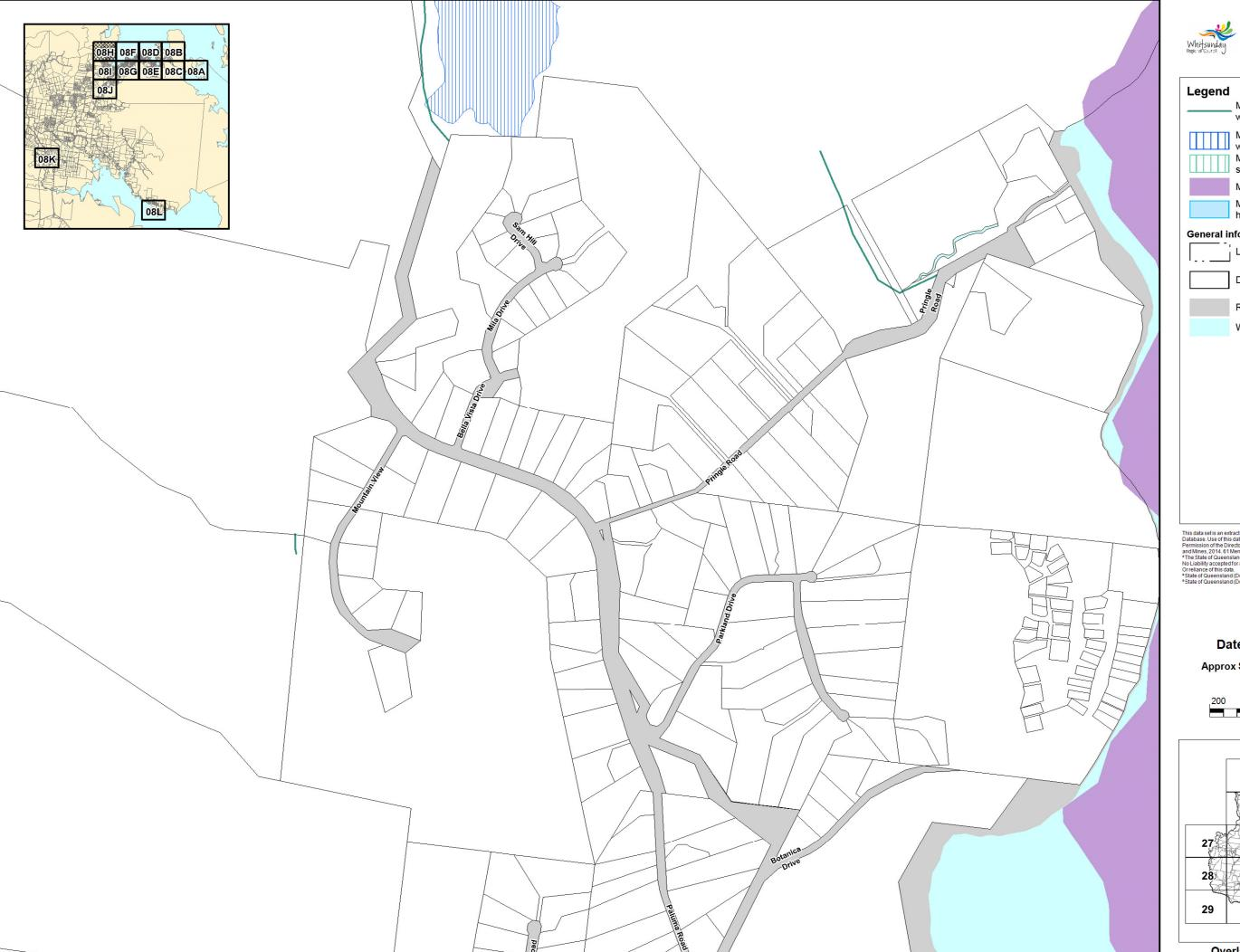
MSES - High ecological value waters (Wetlands)

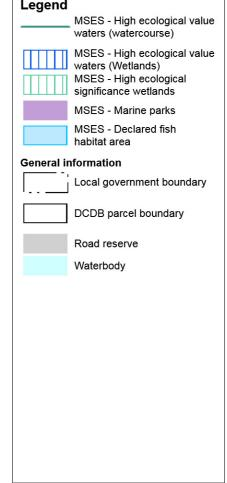
MSES - Marine parks MSES - Declared fish

Local government boundary

DCDB parcel boundary





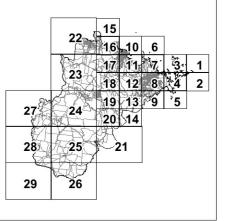


This data set is an extract from Queensland's digital cadastral
Database. Use of this data set may be approved with the written
Permission of the Director General, Department of Natural Resources
and Mines, 2014. 61 Meny Street, Brisbane, 4000, Queensland, Australia
"The State of Queensland (Dept. of Natural Resources and Mines, 2014.
No Liability accepted for any loss or damage that may arise from the use of
Or reliance of this data.
"State of Queensland (Department of Environment and Heritage Protection) 2014.
"State of Queensland (Department of Natural Resources and Mines) 2013

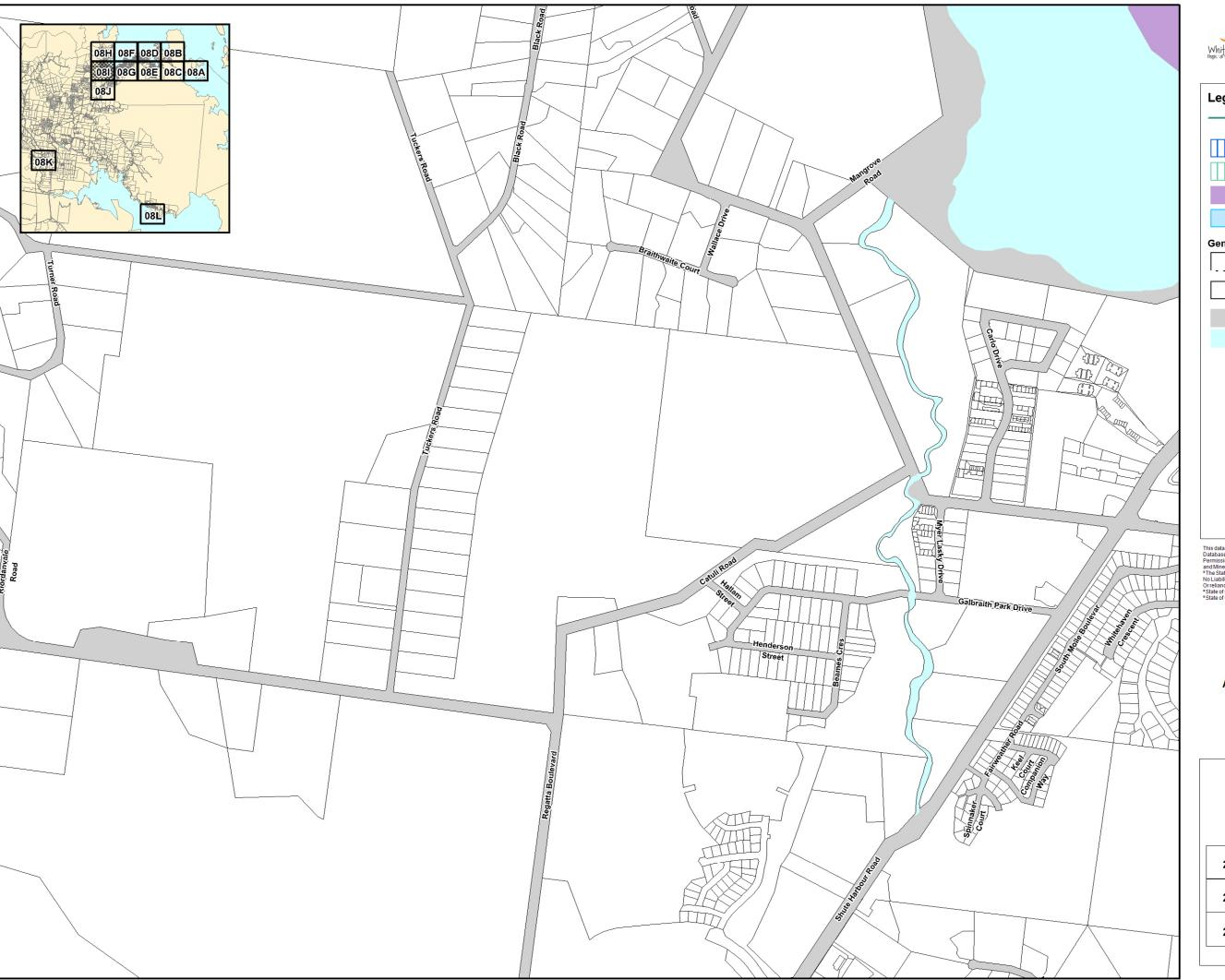
Map 1

Date: 18/04/2017

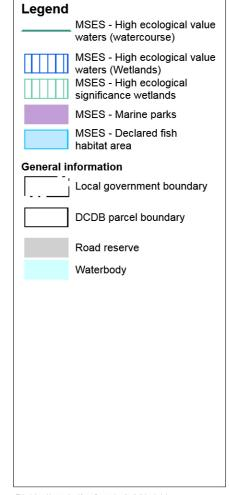




Overlay map - WW1 - 08H





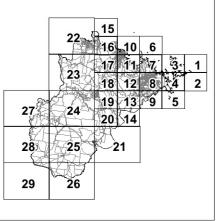


This data set is an extract from Queensland's digital cadastral
Database. Use of this data set may be approved with the written
Permission of the Director General, Department of Natural Resources
and Mines, 2014. 61 Meny Street, Brisbane, 4000, Queensland, Australia
*The State of Queensland (Dept. of Natural Resources and Mines, 2014.
No Liability accepted for any loss or damage that may arise from the use of
Or reliance of this data.
*State of Queensland (Department of Environment and Herntage Protection) 2014
*State of Queensland (Department of Natural Resources and Mines) 2013

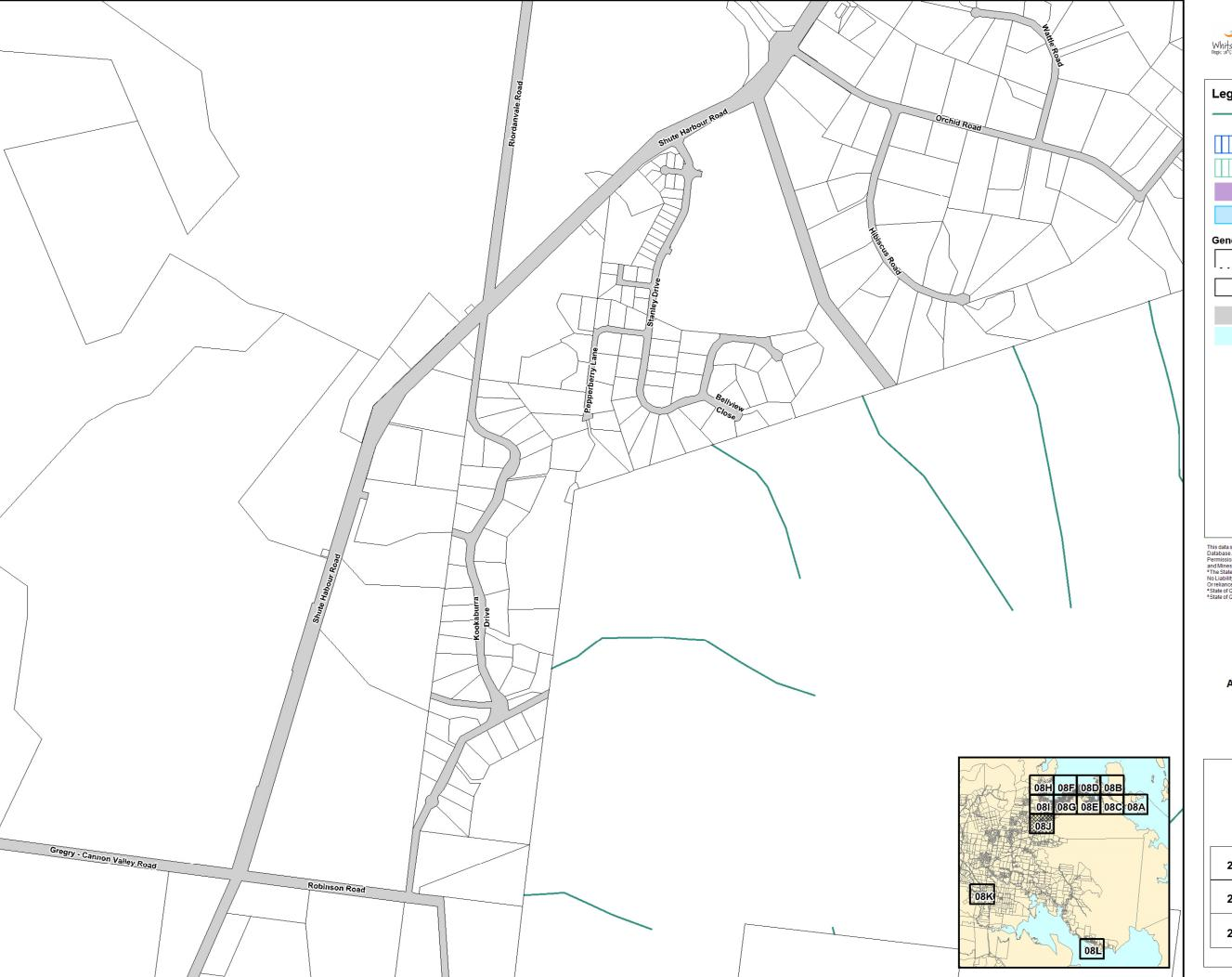
Map 1

Date: 18/04/2017

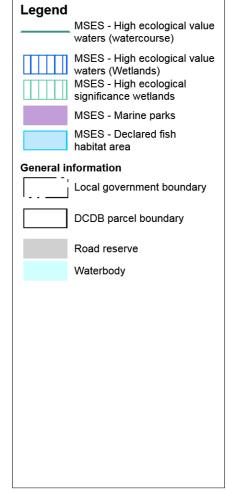




Overlay map - WW1 - 08I





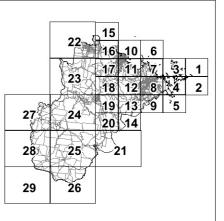


This data set is an extract from Queensland's digital cadastral
Database. Use of this data set may be approved with the written
Permission of the Director General, Department of Natural Resources
and Mines, 2014. 61 Merry Street, Brisbane, 4000, Queensland, Australia
*The State of Queensland (Dept. of Natural Resources and Mines, 2014.
No Liability accepted for any loss or damage that may arke from the use of
Or reliance of this data.
*State of Queensland (Department of Environment and Heritage Protedion) 2014.
*State of Queensland (Department of Natural Resources and Mines) 2013

Map 1

Date: 18/04/2017





Overlay map - WW1 - 08J



waters (watercourse) MSES - High ecological value waters (Wetlands)

MSES - High ecological significance wetlands

MSES - Marine parks MSES - Declared fish habitat area

Local government boundary

DCDB parcel boundary

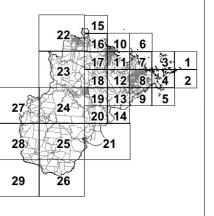
Road reserve

Waterbody

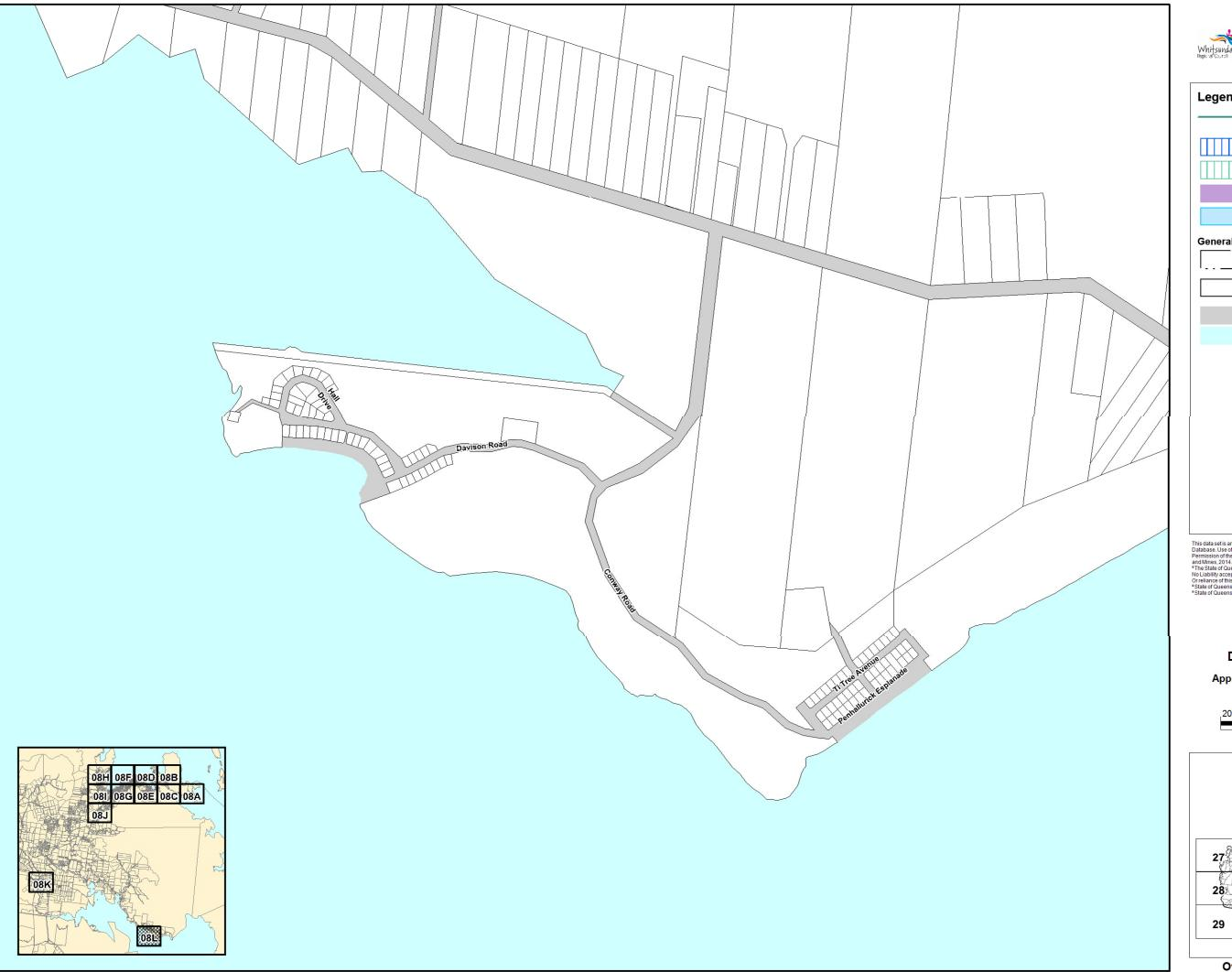
This data set is an extract from Queensland's digital cadastral Database. Use of this data set may be approved with the written Permission of the Director General, Department of Natural Resources and Mines, 2014. 61 Meny Street, Brisbane, 4000, Queensland, Australia *The State of Queensland (Dept. of Natural Resources and Mines, 2014. No Liability accepted for any loss or damage that may arise from the use of Orreliance of this data.

Map 1


Date: 18/04/2017



Overlay map - WW1 - 08K



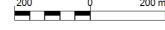


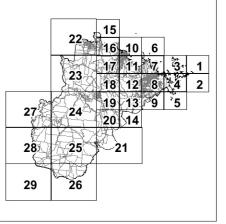


This data set is an extract from Queensland's digital cadastral
Database. Use of this data set may be approved with the written
Permission of the Director General, Department of Natural Resources
and Mines, 2014. 61 Merry Street, Brisbane, 4000, Queensland, Australia
"The State of Queensland (Dept. of Natural Resources and Mines, 2014.
No Liability accepted for any loss or damage that may arise from the use of
Or reliance of this data.
"State of Queensland (Department of Environment and Heritage Protedion) 2014.
"State of Queensland (Department of Natural Resources and Mines) 2013

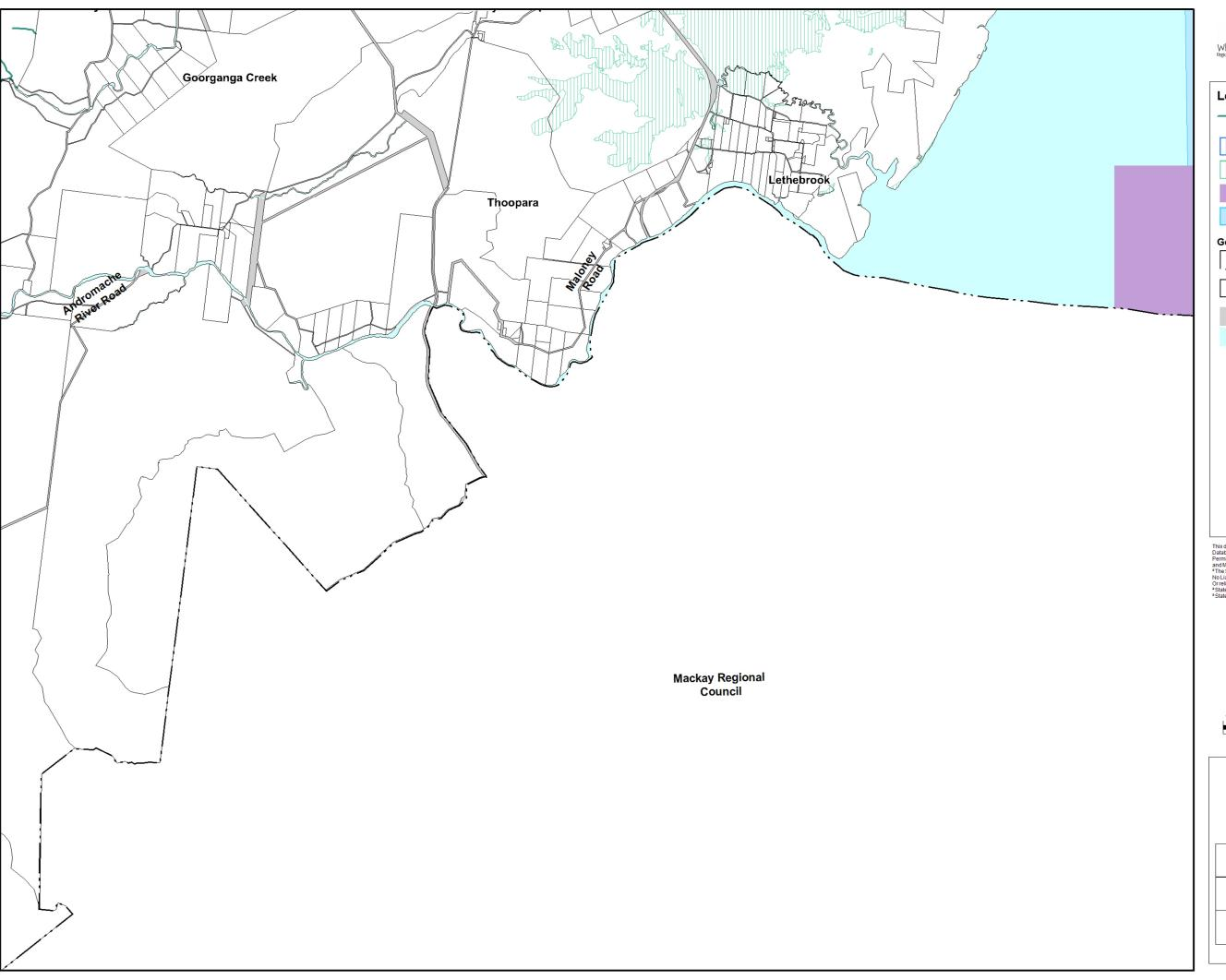
Map 1

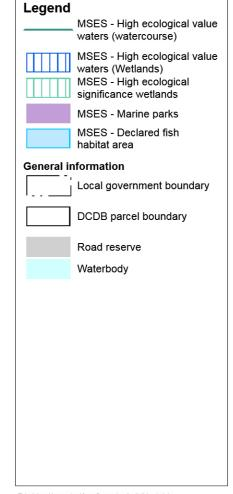
Date: 18/04/2017 Approx Scale @ A3: 1: 10 000





Overlay map - WW1 - 08L

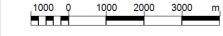


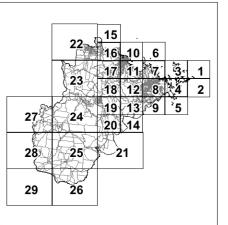


This data set is an extract from Queensland's digital cadastral
Database. Use of this data set may be approved with the written
Permission of the Director General, Department of Natural Resources
and Mines, 2014. 61 Merry Street, Brisbane, 4000, Queensland, Australia
*The State of Queensland (Dept. of Natural Resources and Mines, 2014.
No Liability accepted for any loss or damage that may arise from the use of
Or reliance of this data.
*State of Queensland (Department of Environment and Heritage Protection) 2014.
*State of Queensland (Department of Natural Resources and Mines) 2013

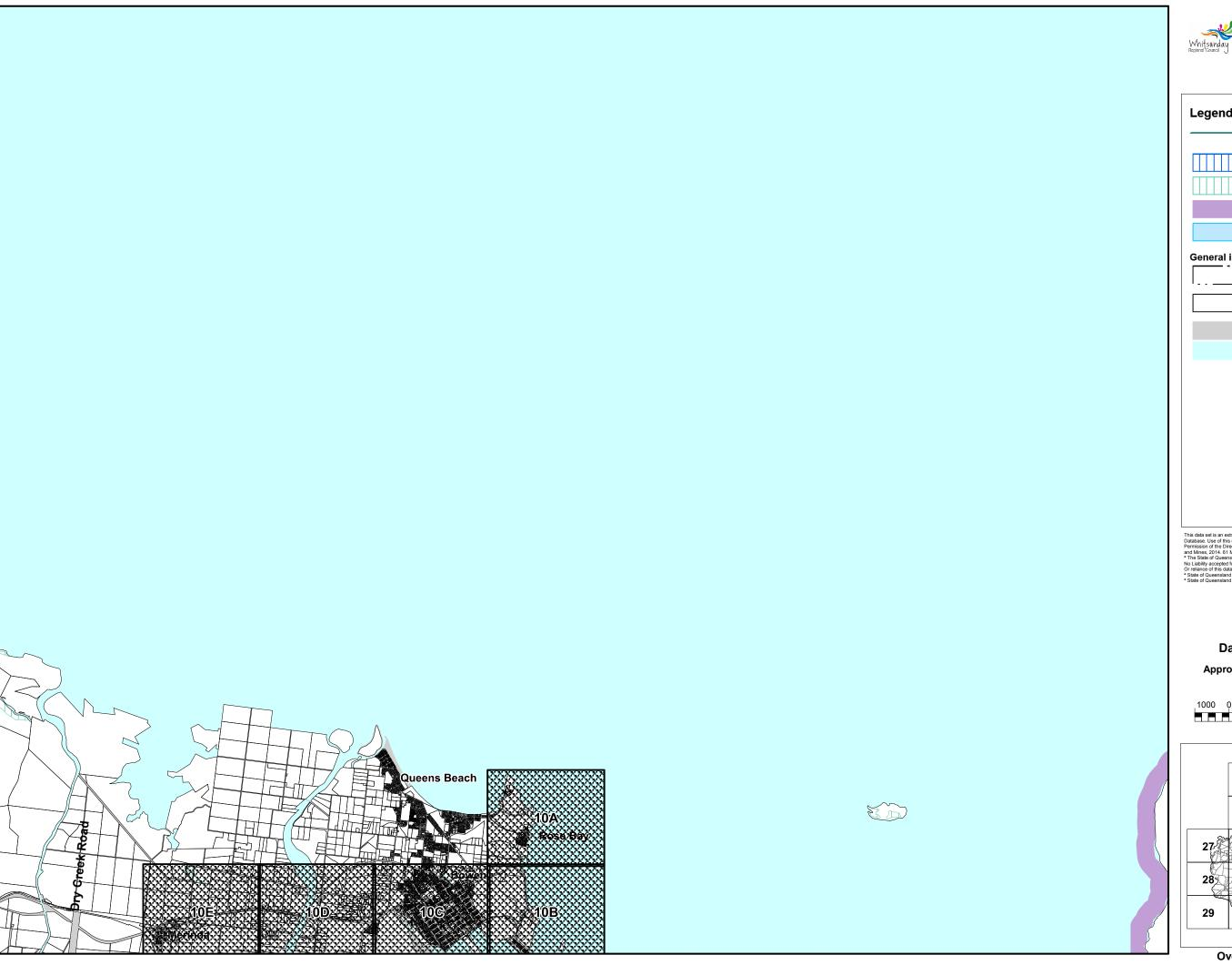
Map 1

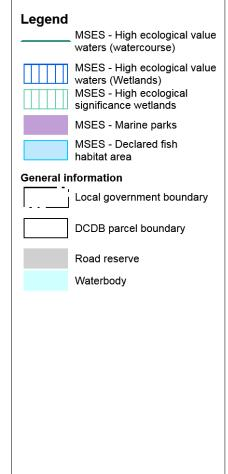
Date: 18/04/2017





Overlay map - WW1 - 09





This data set is an extract from Queensland's digital cadastral patabase. Use of this data set may be approved with the written Permission of the Director General, Department of Natural Resources and Mines, 2014. 61 Merly Street, Brisbane, 4000, Queensland, Australia and Mines, 2014. 6, 16 Merly Street, Brisbane, 4000, Queensland, Australia and Mines, 2014. No Liability accepted for any loss or damage that may arise from the use of Or reliance of this data.

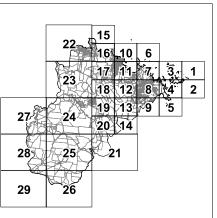
^a State of Queensland (Department of Environment and Heritage Protection) 20^a State of Queensland (Department of Natural Resources and Mines) 2013

Map 1

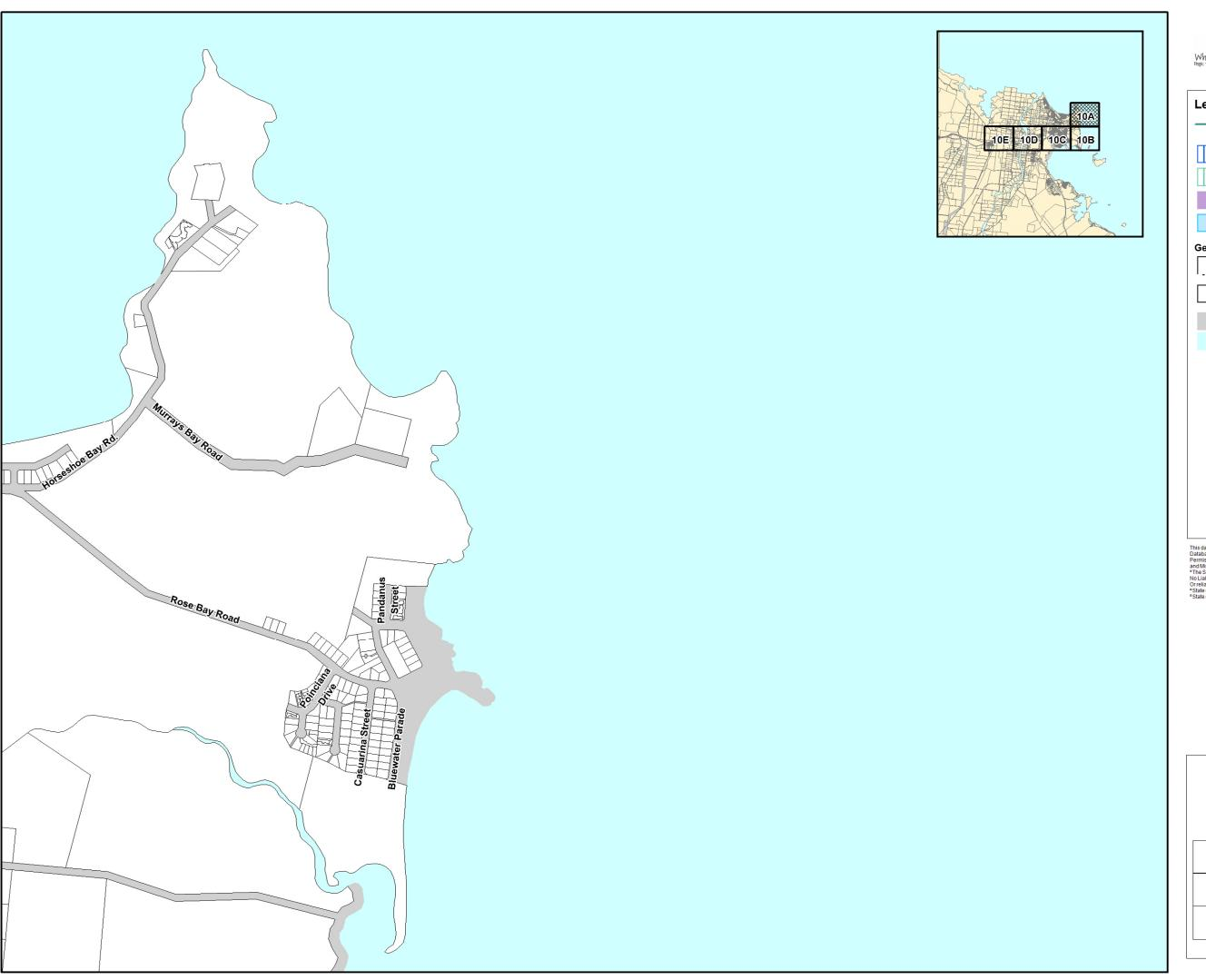
Date: 18/04/2017

Approx Scale @ A3: 1: 100 000

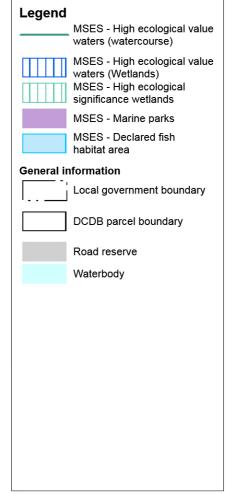
1000 0 1000 2000 3000 m



Overlay map - WW1 - 10





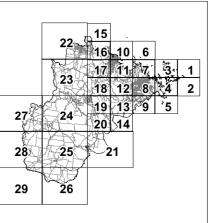


This data set is an extract from Queenstand's digital cadastral
Database. Use of this data set may be approved with the written
Permission of the Director General, Department of Natural Resources
and Mines, 2014. 61 Merry Street, Brisbane, 4000, Queenstand, Australia
"The State of Queensland (Dept. of Natural Resources and Mines, 2014.
No Liability accepted for any loss or damage that may arise from the use of
Or reliance of this data.
"State of Queensland (Department of Environment and Heritage Protection) 2014.
"State of Queensland (Department of Natural Resources and Mines) 2013

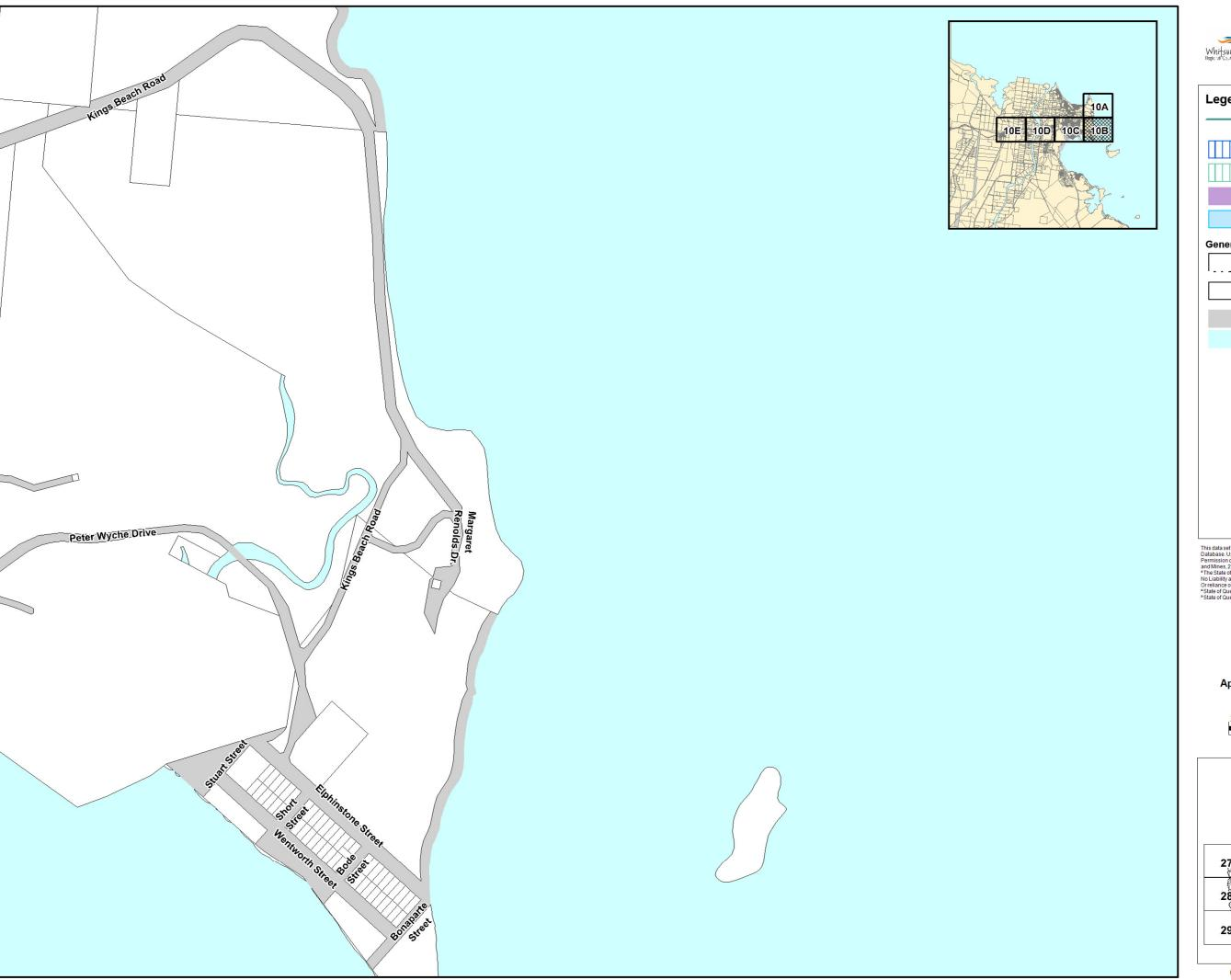
Map 1

Date: 18/04/2017 🛕

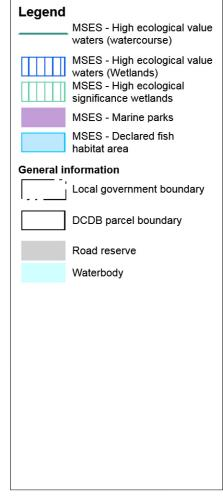




Overlay map - WW1 - 10A





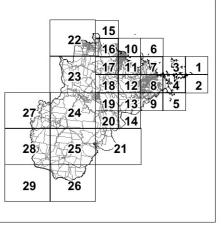


This data set is an extract from Queenstand's digital cadastral
Database. Use of this data set may be approved with the written
Permission of the Director General, Department of Natural Resources
and Mines, 2014. 61 Merry Street, Brisbane, 4000, Queenstand, Australia
"The State of Queensland (Dept. of Natural Resources and Mines, 2014.
No Liability accepted for any loss or damage that may arise from the use of
Or reliance of this data.
"State of Queensland (Department of Environment and Heritage Protection) 2014.
"State of Queensland (Department of Natural Resources and Mines) 2013

Map 1

Date: 18/04/2017 🛕





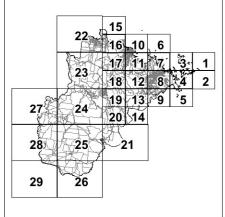
Overlay map - WW1 - 10B



MSES - High ecological value waters (watercourse) MSES - High ecological value MSES - High ecological significance wetlands MSES - Marine parks MSES - Declared fish Local government boundary DCDB parcel boundary

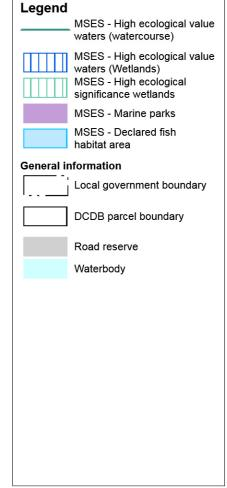
Date: 18/04/2017











This data set is an extract from Queensland's digital cadastral
Database. Use of this data set may be approved with the written
Permission of the Director General, Department of Natural Resources
and Mines, 2014. 61 Meny Shreet, Brisbane, 4000, Queensland, Australia
"The State of Queensland (Dept. of Natural Resources and Mines, 2014.
No Liability accepted for any loss or damage that may arise from the use of
Or reliance of this data.

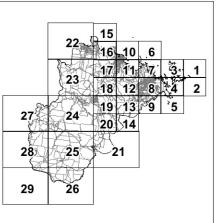
*State of Queensland (Department of Environment and Heritage Protection) 2014

*State of Queensland (Department of Natural Resources and Mines) 2013

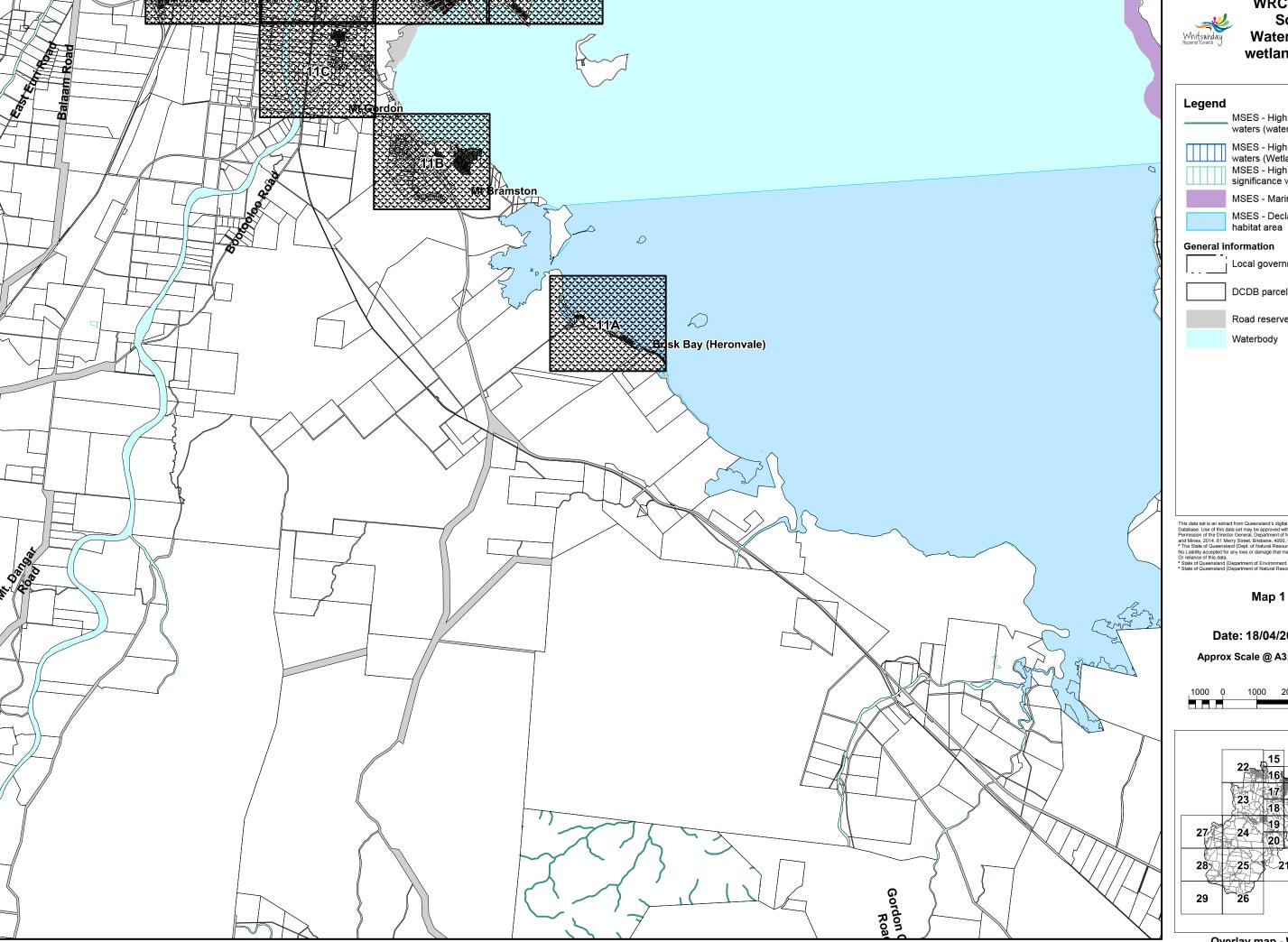
Мар 1

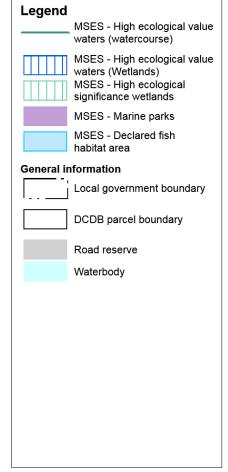
Date: 18/04/2017






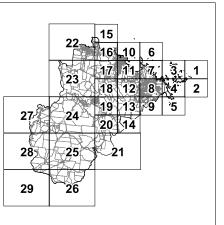
Overlay map - WW1 - 10E



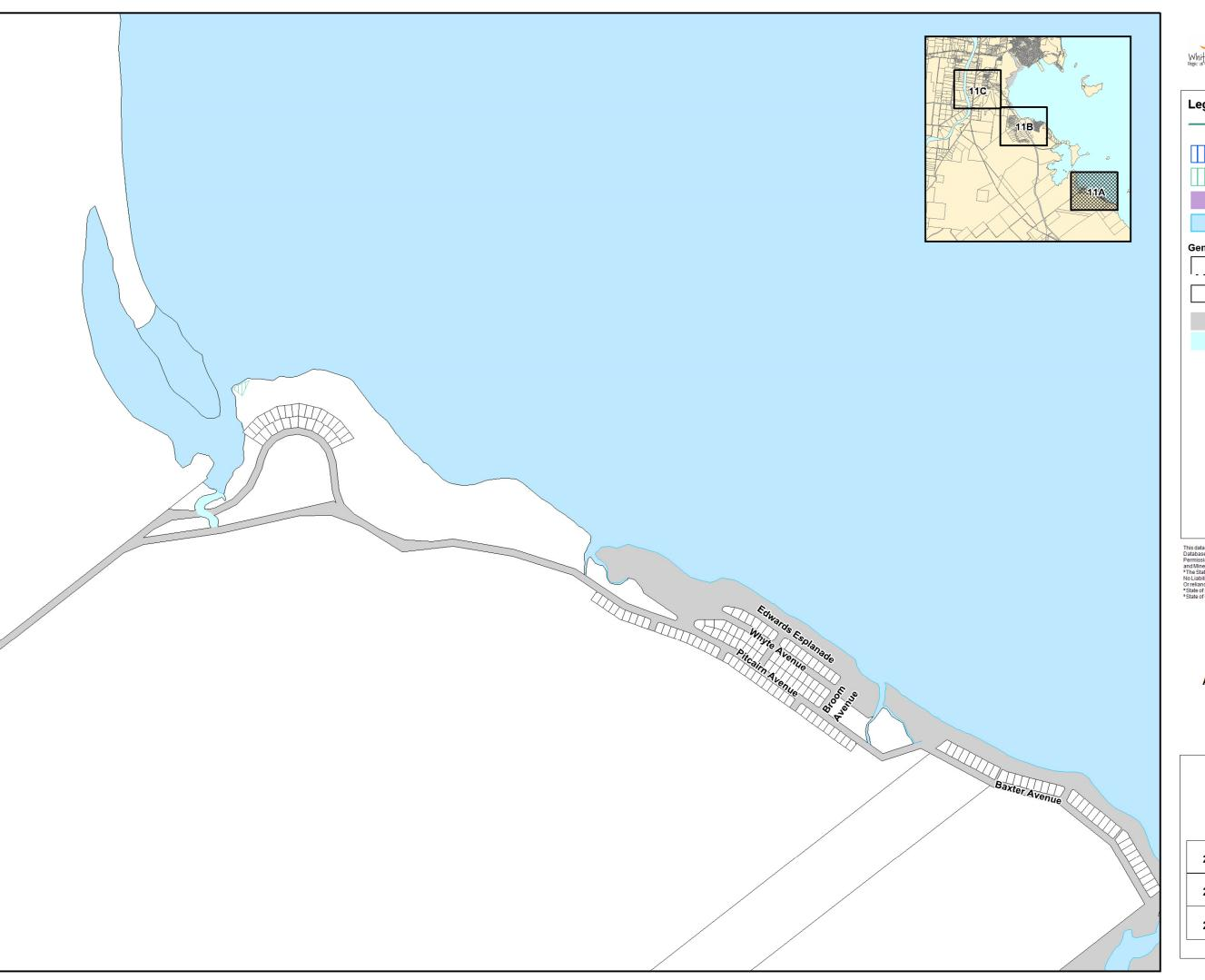


Date: 18/04/2017






Overlay map - WW1 - 11





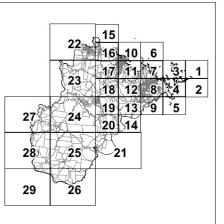


This data set is an extract from Queensland's digital cadastral
Database. Use of this data set may be approved with the written
Permission of the Director General, Department of Natural Resources
and Mines, 2014. 61 Merry Street, Brisbane, 4000, Queensland, Australia
*The State of Queensland (Dept. of Natural Resources and Mines, 2014.
No Liability accepted for any loss or damage that may arise from the use of
Or reliance of this data.
*State of Queensland (Department of Environment and Heritage Protedion) 2014.
*State of Queensland (Department of Natural Resources and Mines) 2013

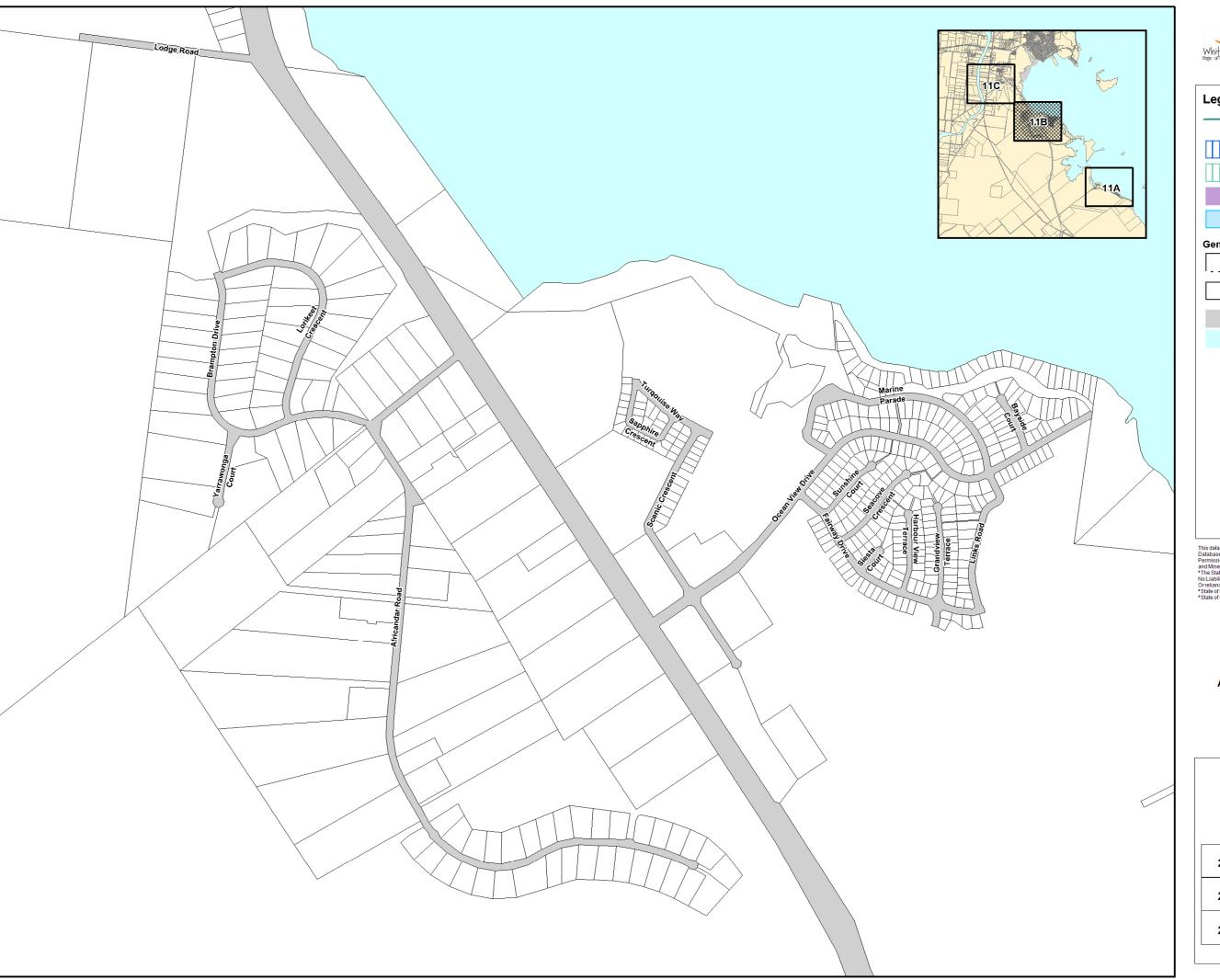
Map 1

Date: 18/04/2017 🛕

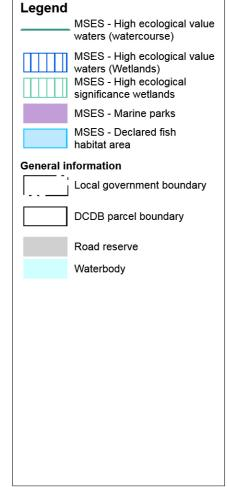




Overlay map - WW1 - 11A





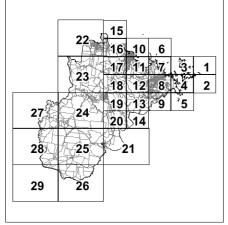


This data set is an extract from Queensland's digital cadastral
Database. Use of this data set may be approved with the written
Permission of the Director General, Department of Natural Resources
and Mines, 2014. 61 Meny Street, Brisbane, 4000, Queensland, Australia
"The State of Queensland (Dept. of Natural Resources and Mines, 2014.
No Liability accepted for any loss or damage that may arise from the use of
Or reliance of this data.
"State of Queensland (Department of Environment and Heritage Protection) 2014.
"State of Queensland (Department of Natural Resources and Mines) 2013

Map 1

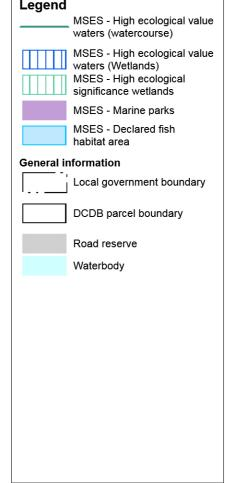
Date: 18/04/2017





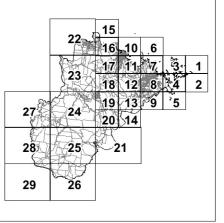
Overlay map - WW1 - 11B



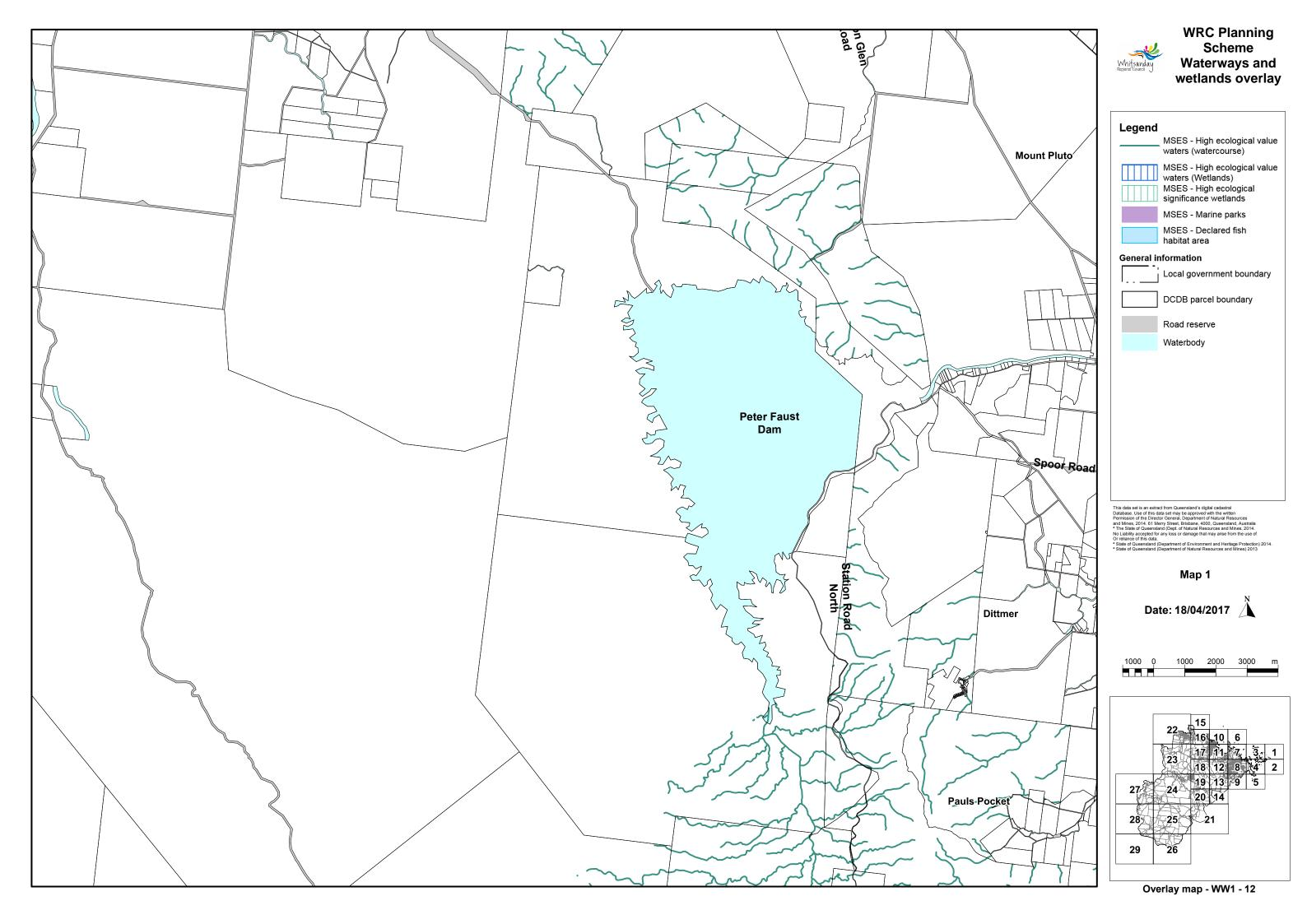


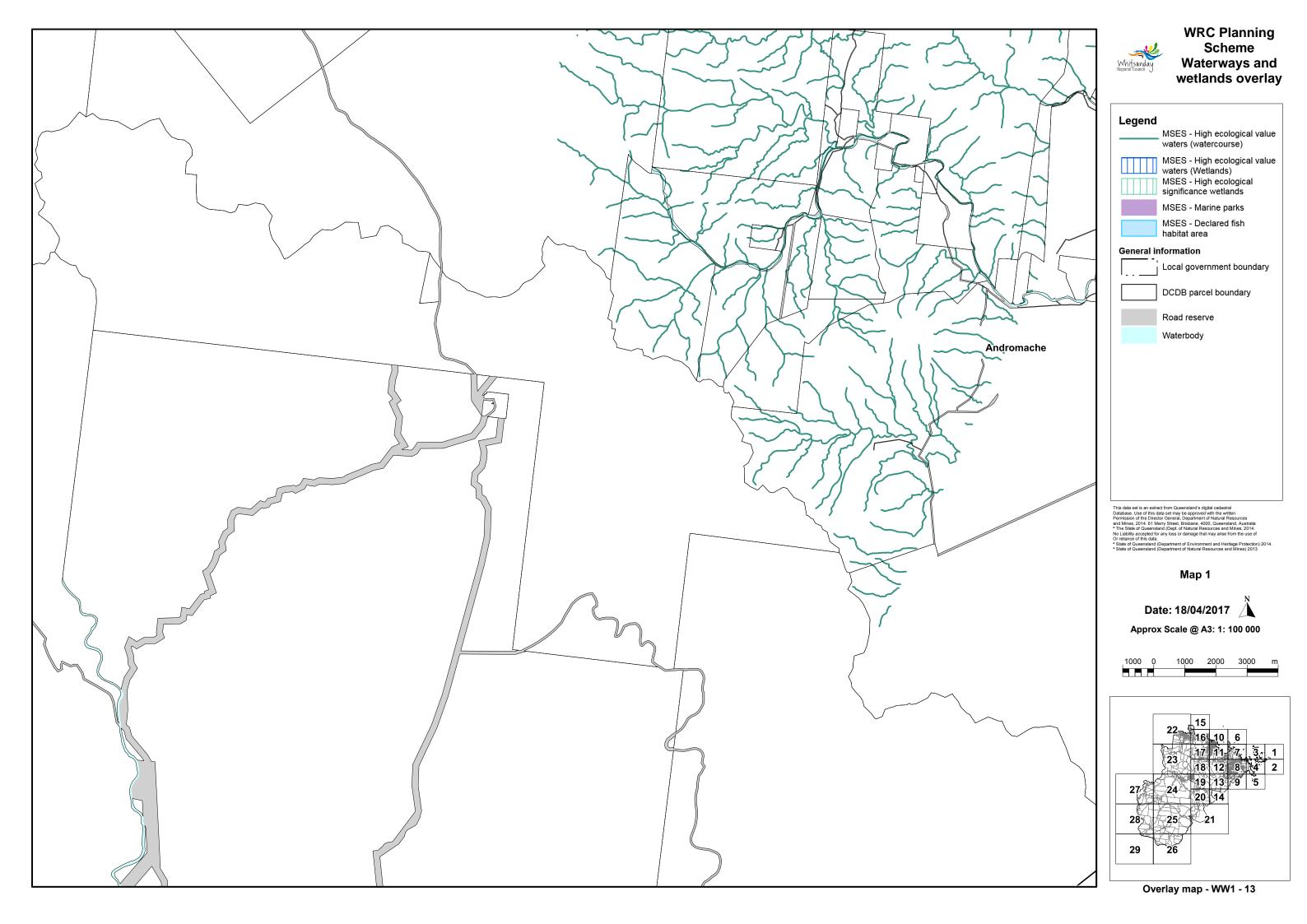
Date: 18/04/2017

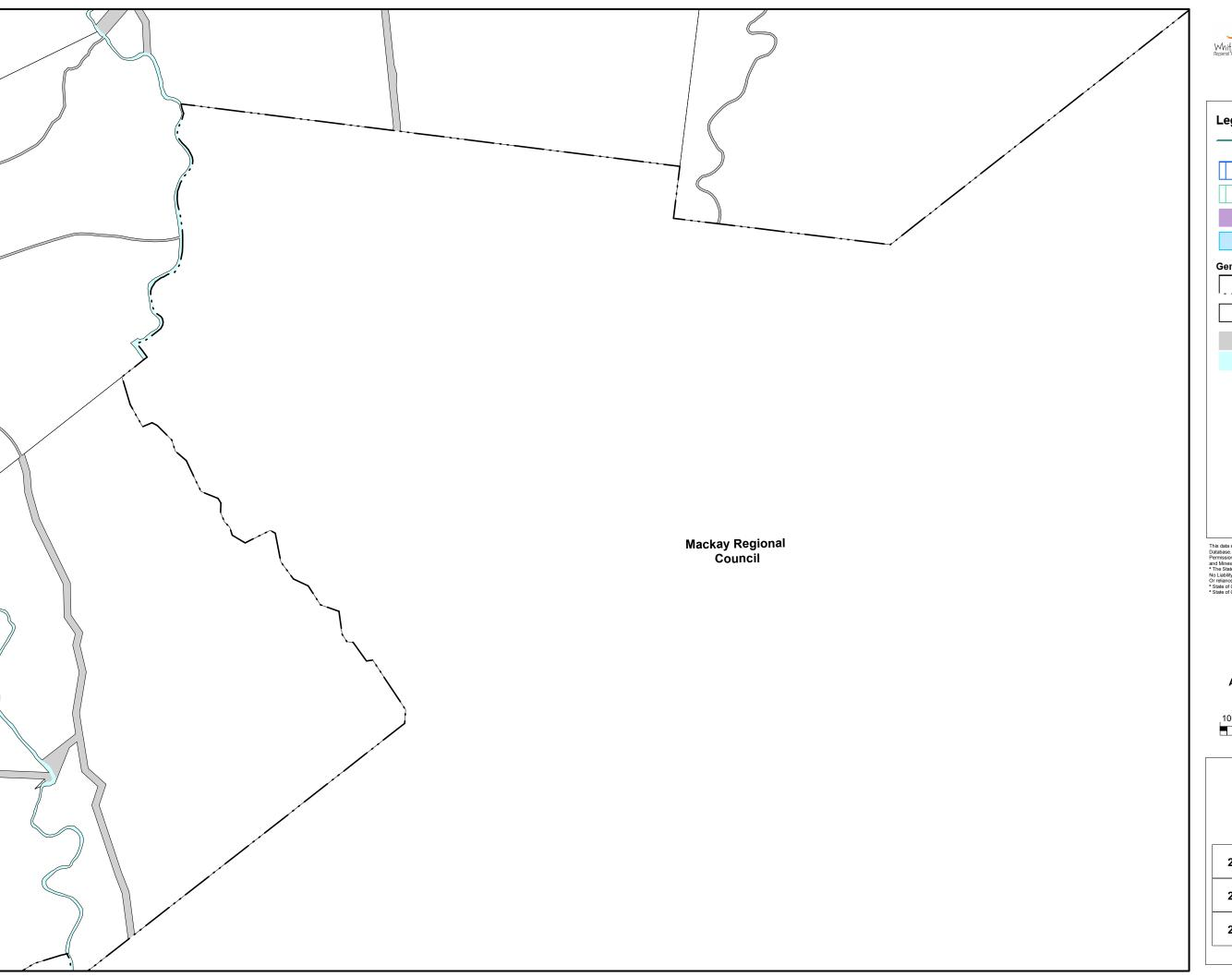





Overlay map - WW1 - 11C











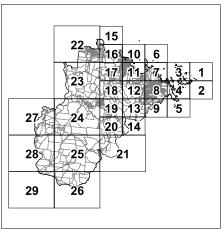
This data set is an extract from Queensland's digital cadastral Database. Use of this data set may be approved with the written Permission of the Director General, Department of Natural Resources and Mines, 2014. 61 Merry Street, Brisbane, 4000, Queensland, Australia * The State of Queensland (Dep of Natural Resources and Mines, 2014. No Liability accepted for any loss or damage that may arise from the use of or reliance of this data. * State of Queensland (Department of Environment and Heritage Protection) * State of Queensland (Department of Natural Resources and Mines) 2013

Map 1

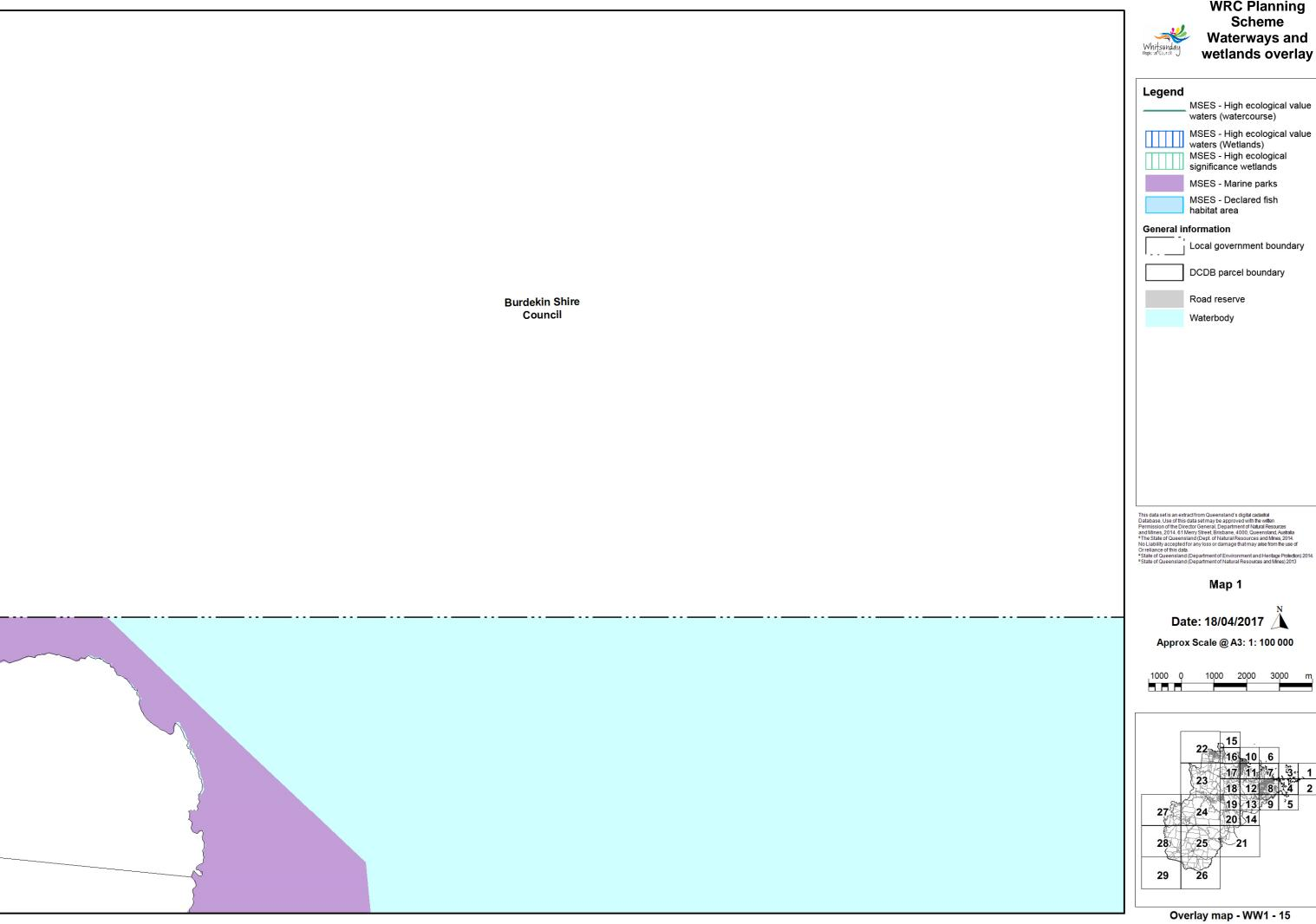
Date: 18/04/2017

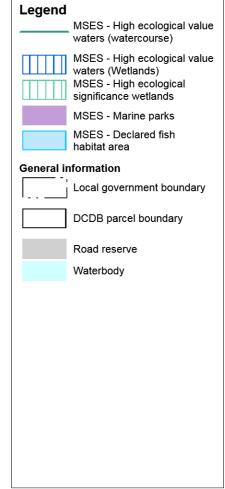
Approx Scale @ A3: 1: 100 000

1000 2000 3000 m 1000 Q



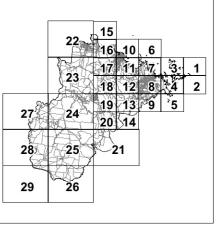
Overlay map - WW1 - 14

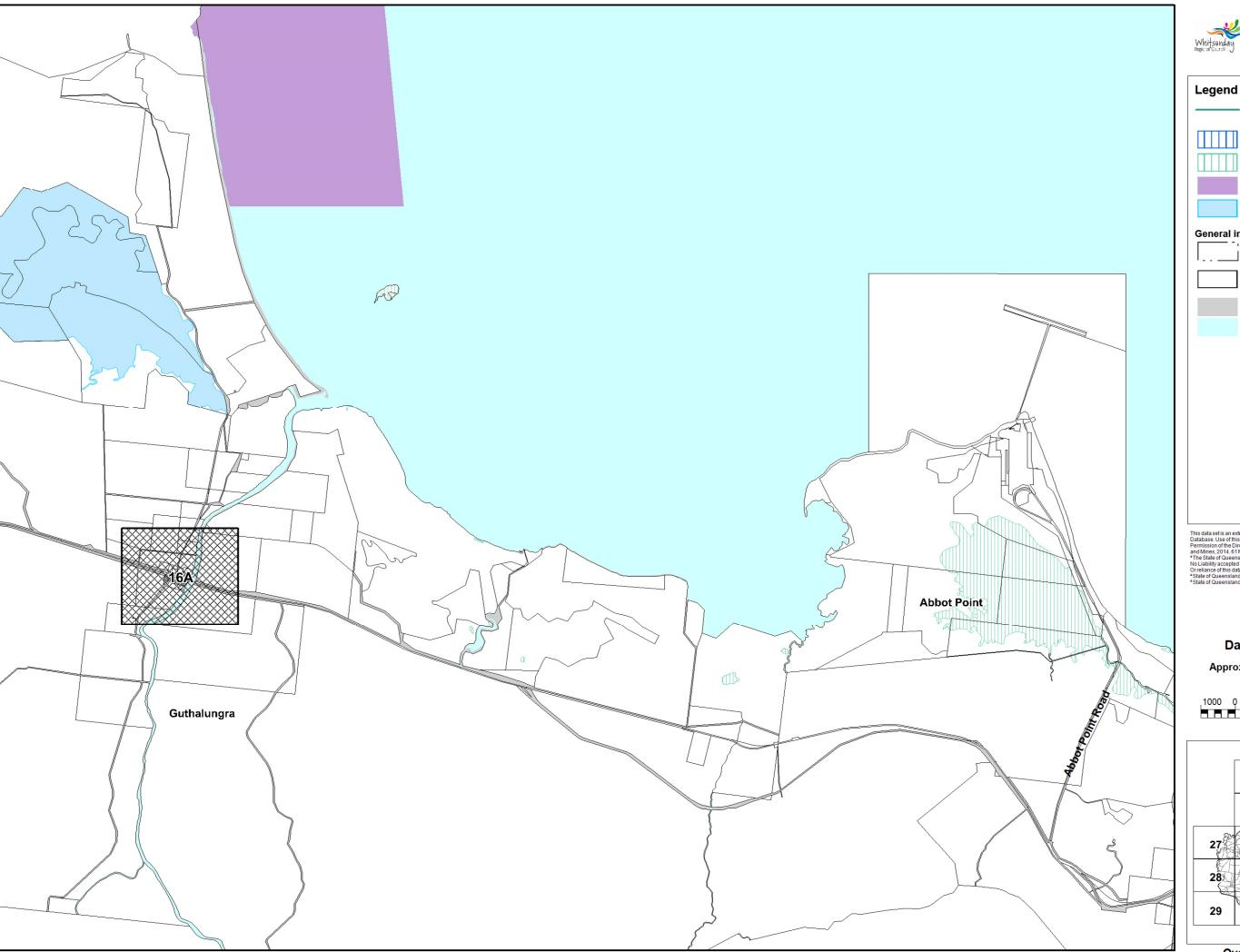


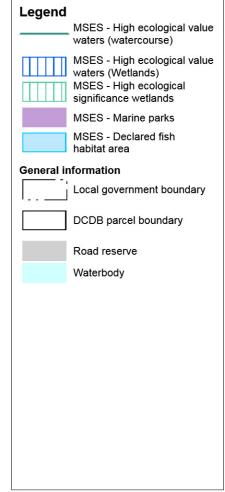


Approx Scale @ A3: 1: 100 000

,1000 Q 1000 2000 3000 m,






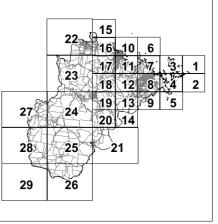


This data set is an extract from Queensland's digital cadastral
Database. Use of this data set may be approved with the written
Permission of the Director General, Department of Natural Resources
and Mines, 2014. 61 Merry Street, Brisbane, 4000, Queensland, Australia
*The State of Queensland (Dept. of Natural Resources and Mines, 2014.
No Liability accepted for any loss or damage that may arise from the use of
Or reliance of this data.
*State of Queensland (Department of Environment and Heritage Protection) 2014.
*State of Queensland (Department of Natural Resources and Mines) 2013

Map 1

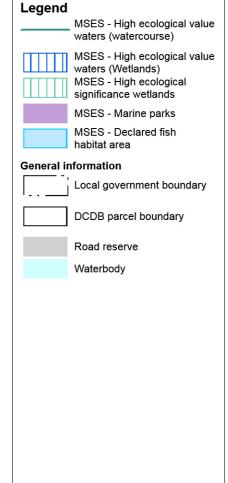
Date: 18/04/2017





Overlay map - WW1 - 16

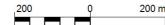


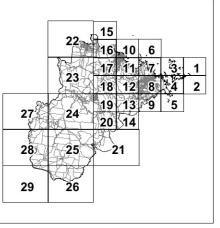


This data set is an extract from Queensland's digital cadastral
Database. Use of this data set may be approved with the written
Permission of the Director General, Department of Natural Resources
and Mines, 2014. 61 Merry Street, Brisbane, 4000, Queensland, Australia
*The State of Queensland (Dept. of Natural Resources and Mines, 2014.
No Liability accepted for any loss or damage that may arise from the use of
Or reliance of this data.
*State of Queensland (Department of Environment and Heritage Protedion) 2014.
*State of Queensland (Department of Natural Resources and Mines) 2013

Map 1

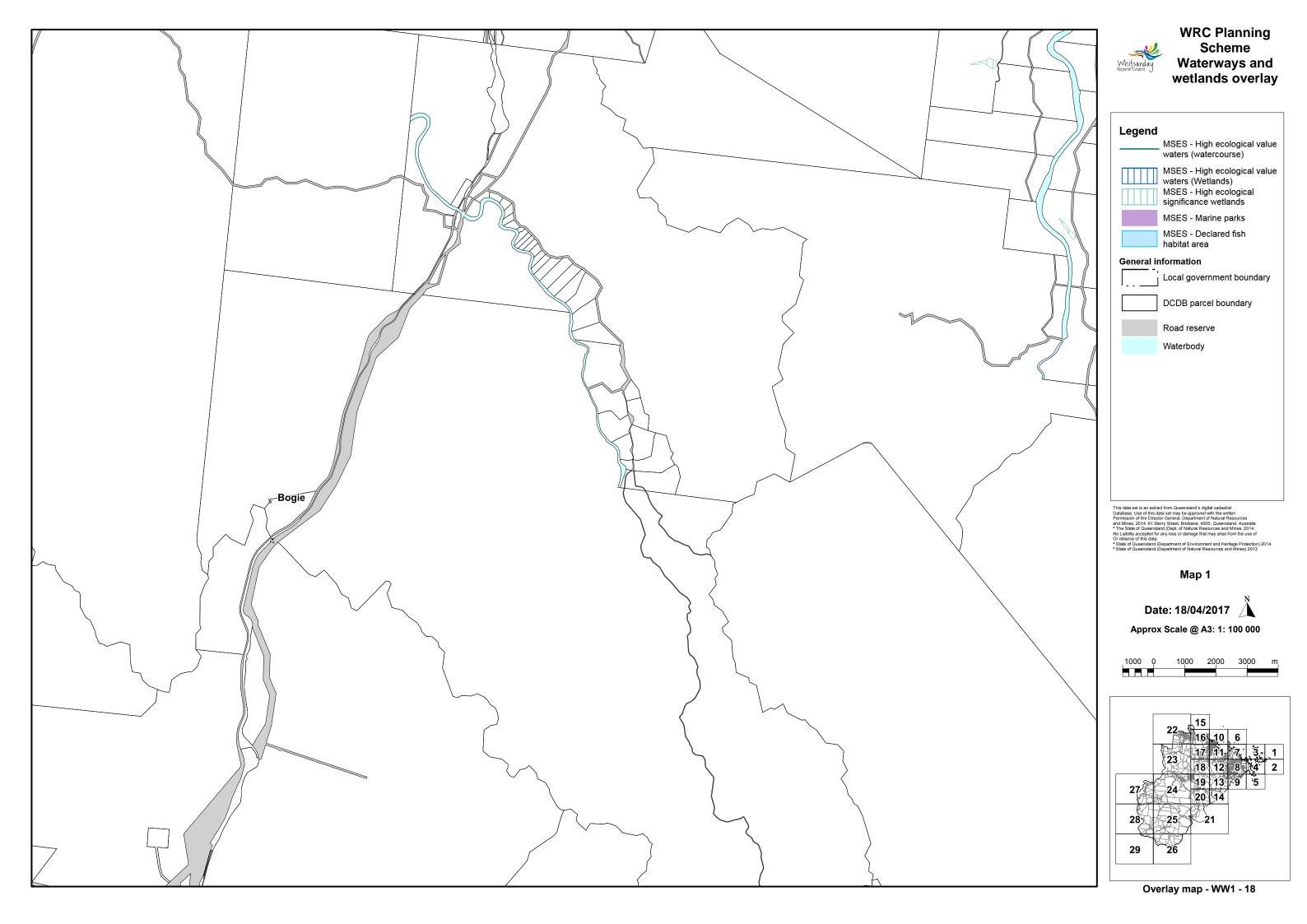
Date: 18/04/2017



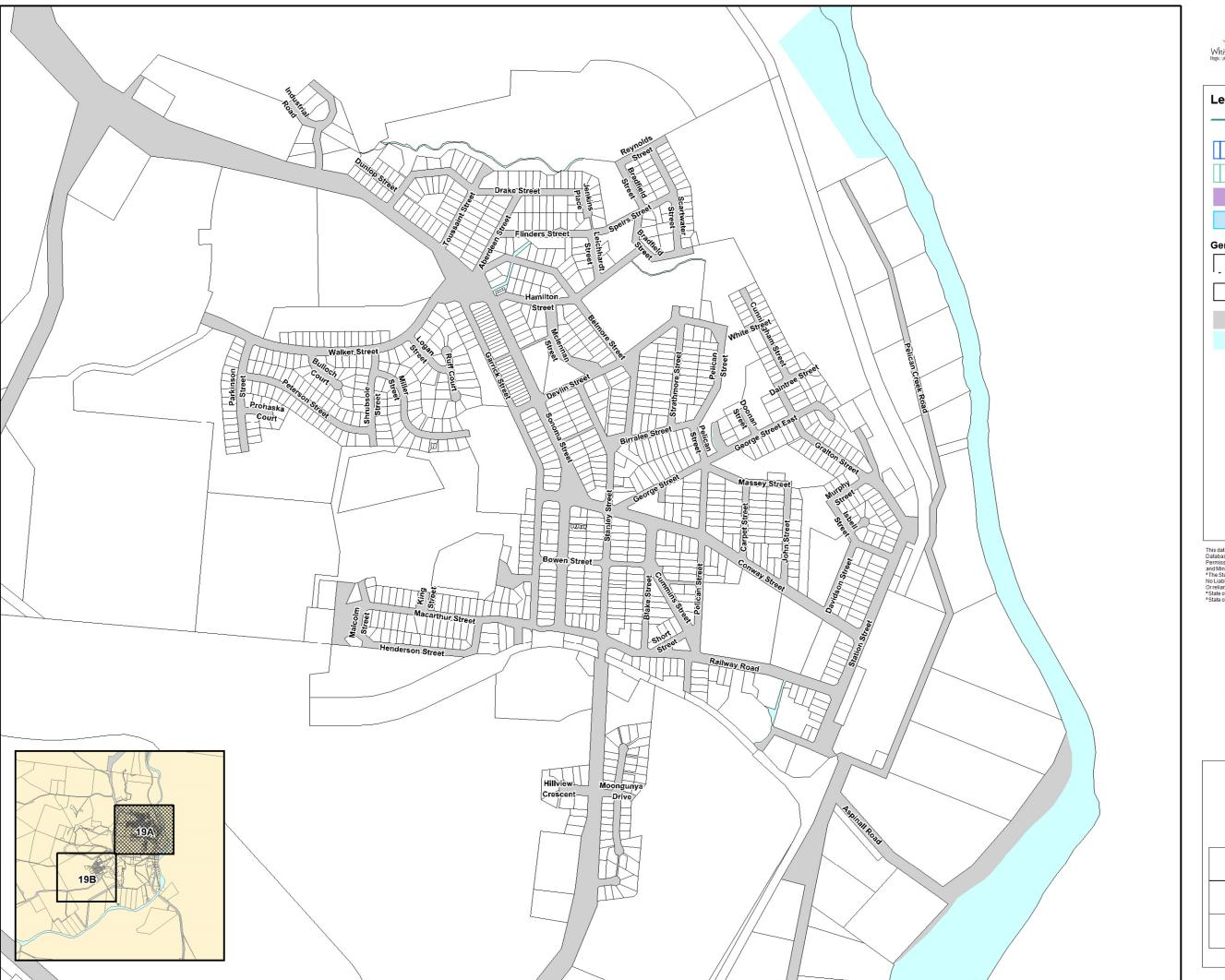


Overlay map - WW1 - 16A

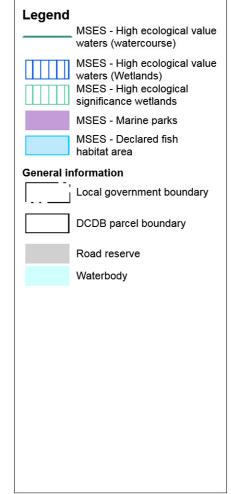










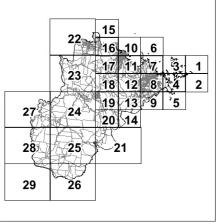


This data set is an extract from Queensland's digital cadastral
Database. Use of this data set may be approved with the written
Permission of the Director General, Department of Natural Resources
and Mines, 2014. 61 Meny Street, Brisbane, 4000, Queensland, Australia
*The State of Queensland (Dept. of Natural Resources and Mines, 2014.
No Liability accepted for any loss or damage that may arise from the use of
Or reliance of this data.
*State of Queensland (Department of Environment and Herritage Protection) 2014
*State of Queensland (Department of Natural Resources and Mines) 2013

Map 1

Date: 18/04/2017

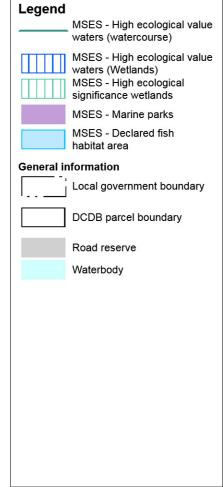




Overlay map - WW1 - 19A





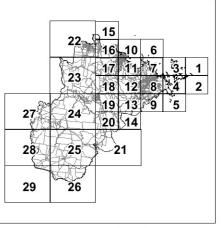


This data set is an extract from Queensland's digital cadastral
Database. Use of this data set may be approved with the written
Permission of the Director General, Department of Natural Resources
and Mines, 2014. 61 Meny Street, Brisbane, 4000, Queensland, Australia
"The State of Queensland (Dept. of Natural Resources and Mines, 2014.
No Liability accepted for any loss or damage that may arise from the use of
Or reliance of this data.
"State of Queensland (Department of Environment and Heritage Protection) 2014.
"State of Queensland (Department of Natural Resources and Mines) 2013

Map 1

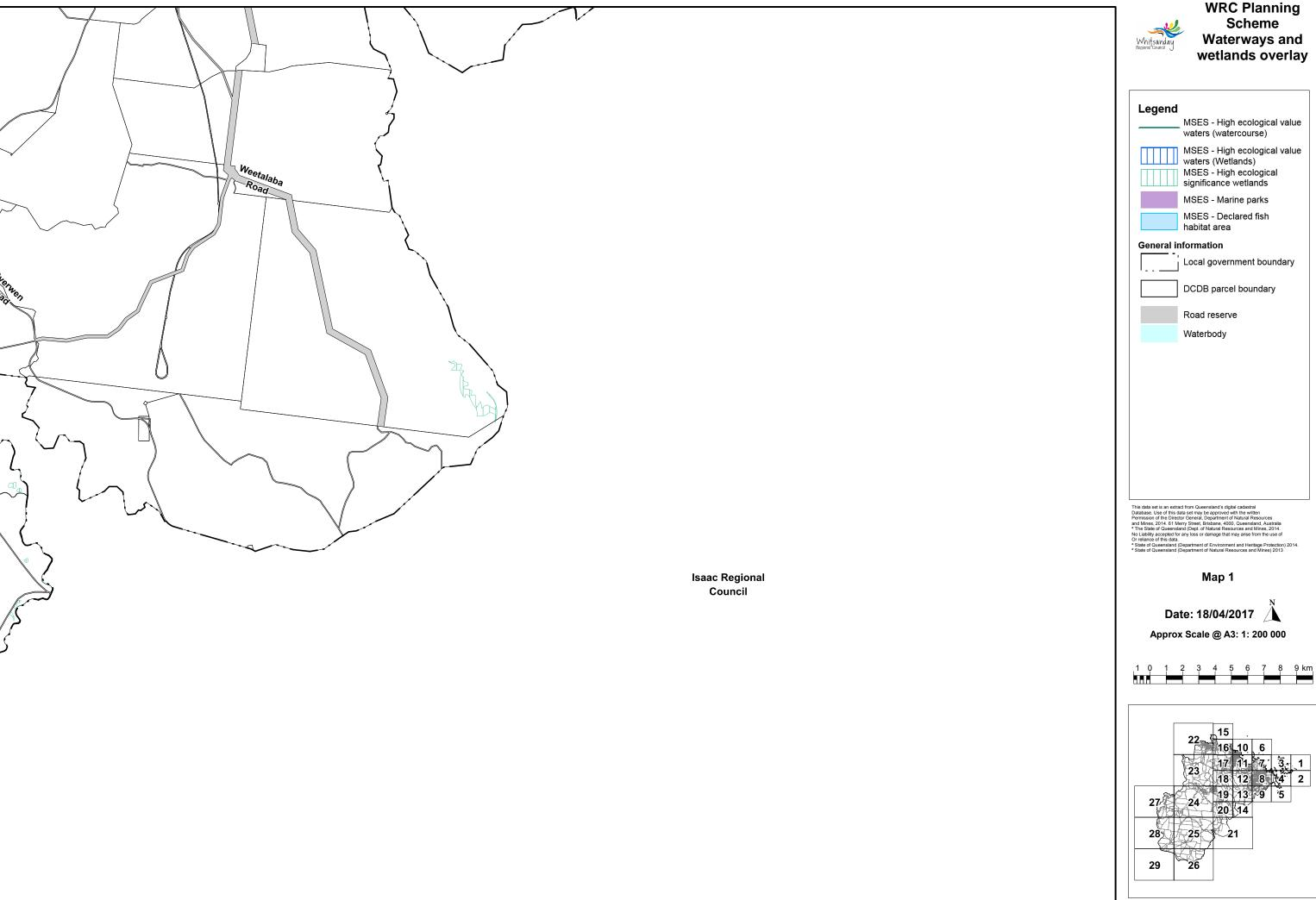
Date: 18/04/2017

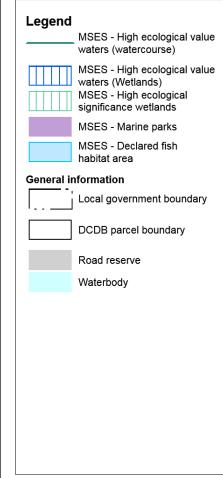




Overlay map - WW1 - 19B



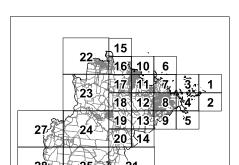




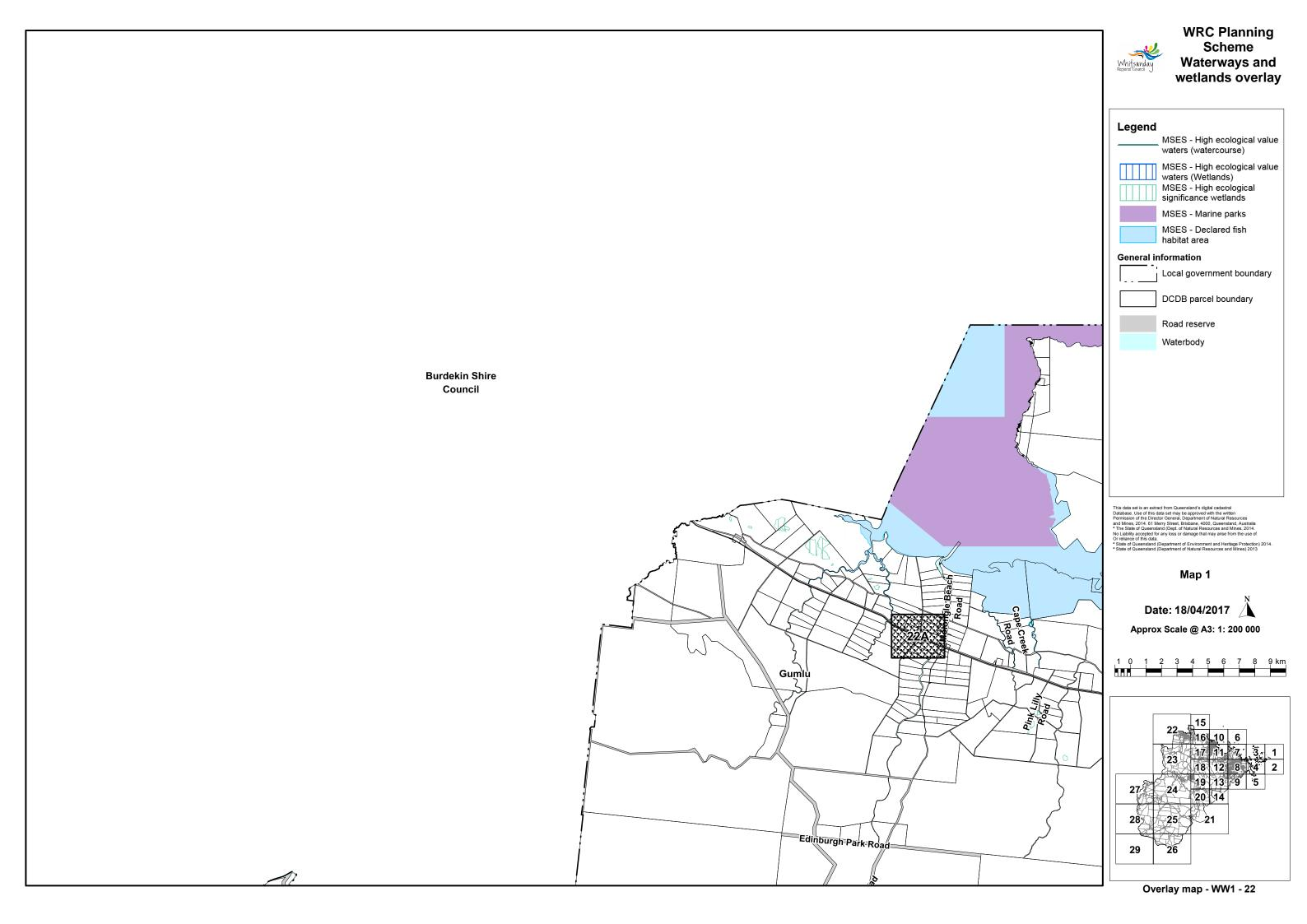
This data set is an extract from Queensland's digital cadastral Database. Use of this data set may be approved with the written Permission of the Director General, Department of Natural Resources and Mines, 2014. 61 Merry Street, Brisbane, 4000, Queensland, Australia * The State of Queensland (Dept. of Natural Resources and Mines, 2014. No Liability accepted for any loss or damage that may arise from the use of or relance of this data. * State of Queensland (Department of Environment and Heritage Protection) 2014. * State of Queensland (Department of Natural Resources and Mines) 2013

Map 1

Date: 18/04/2017



Overlay map - WW1 - 21





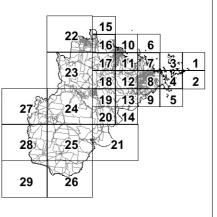
MSES - High ecological value

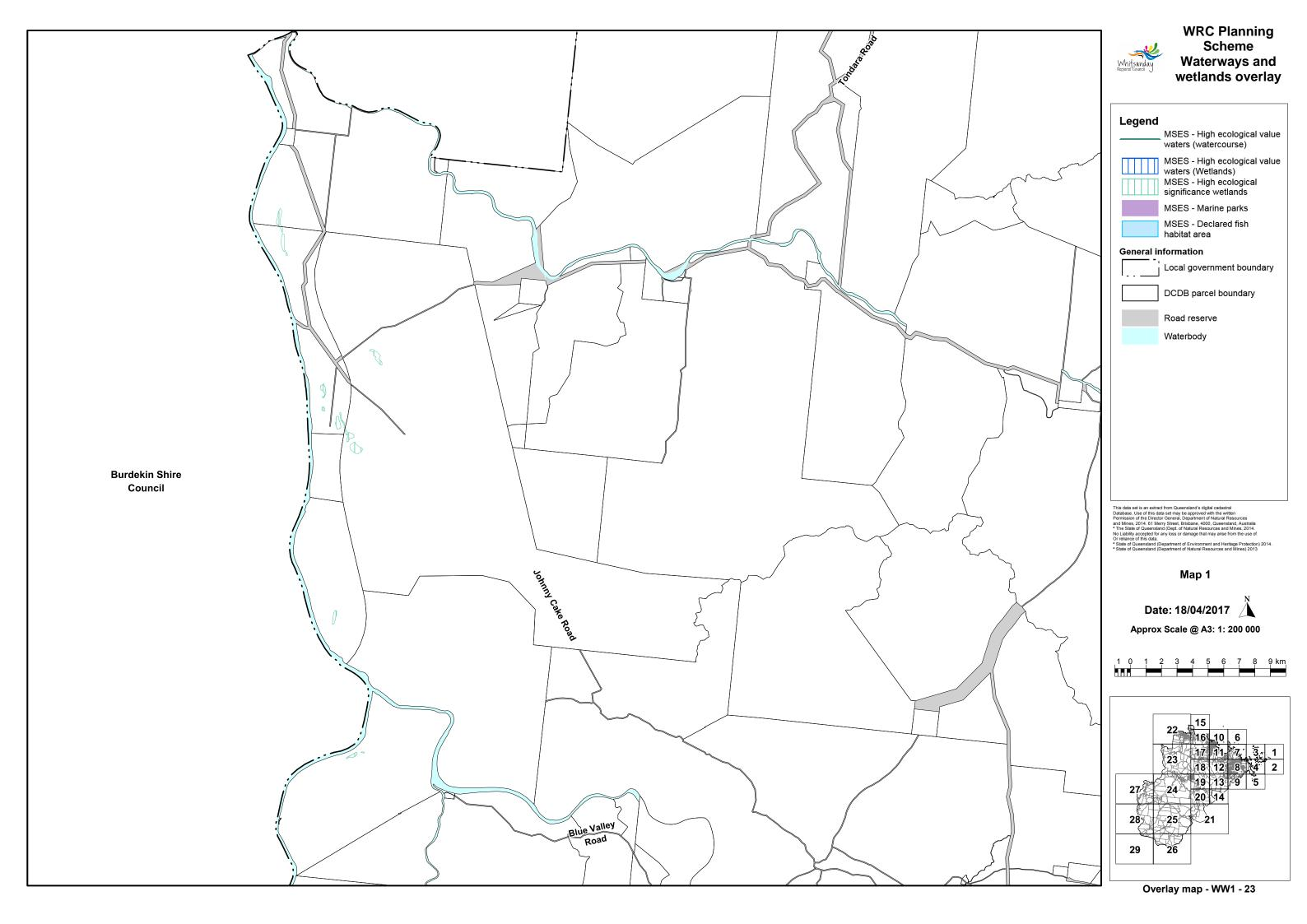
MSES - High ecological value waters (Wetlands)

MSES - Marine parks

Local government boundary

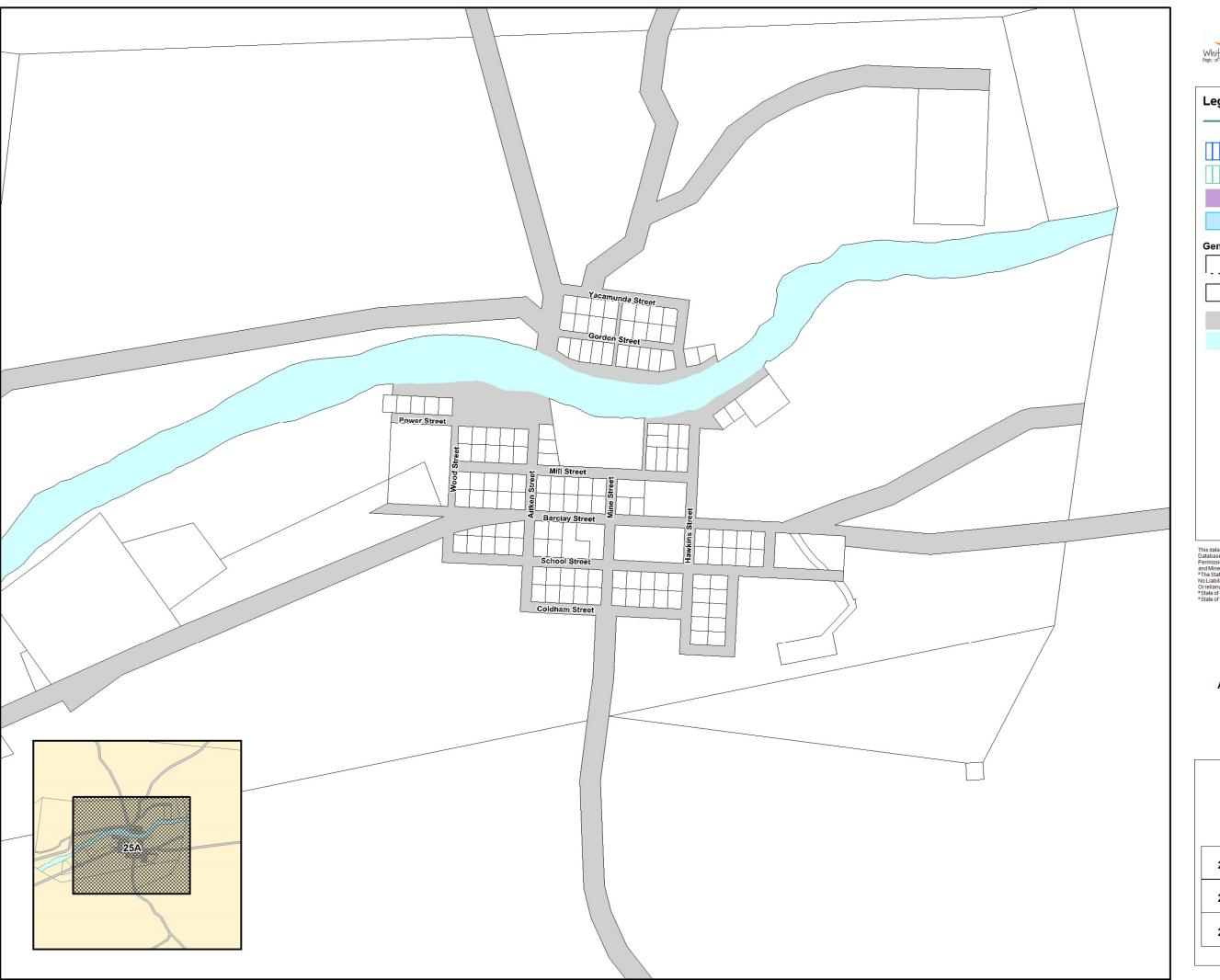
DCDB parcel boundary



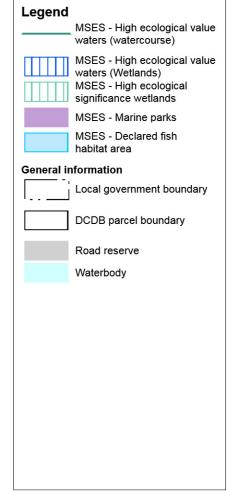











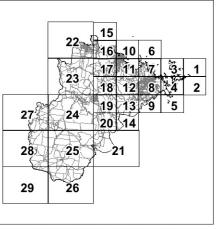


This data set is an extract from Queensland's digital cadastral
Database. Use of this data set may be approved with the written
Permission of the Director General, Department of Natural Resources
and Mines, 2014. 61 Meny Street, Brisbane, 4000, Queensland, Australia
*The State of Queensland (Dept. of Natural Resources and Mines, 2014.
No Liability accepted for any loss or damage that may arise from the use of
Or reliance of this data.
*State of Queensland (Department of Environment and Herritage Protection) 2014
*State of Queensland (Department of Natural Resources and Mines) 2013

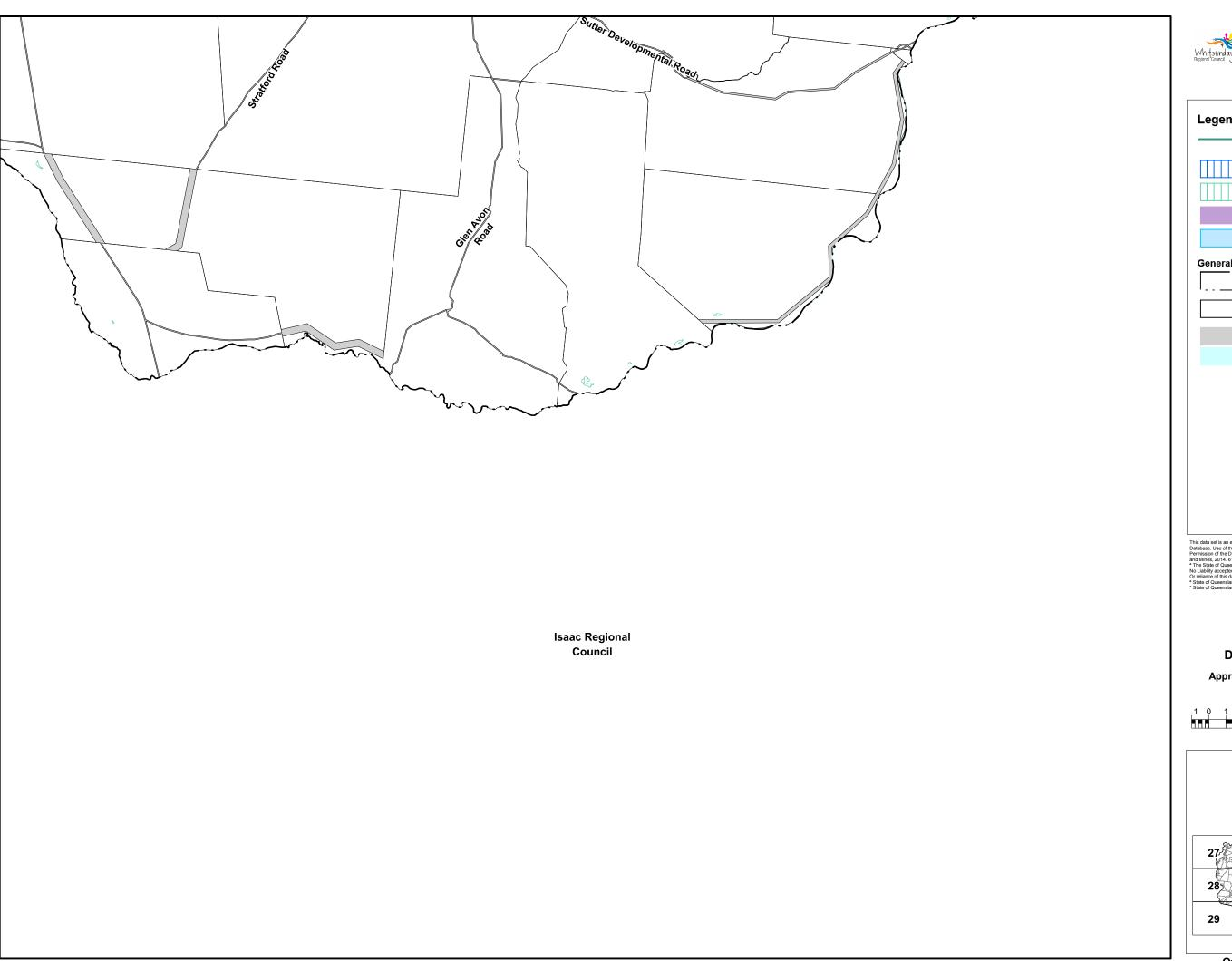
Map 1

Date: 18/04/2017

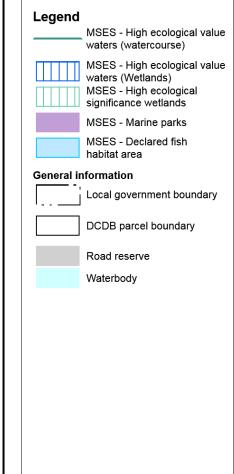




Overlay map - WW1 - 25A



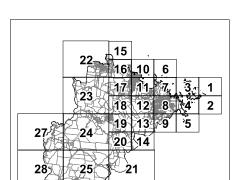




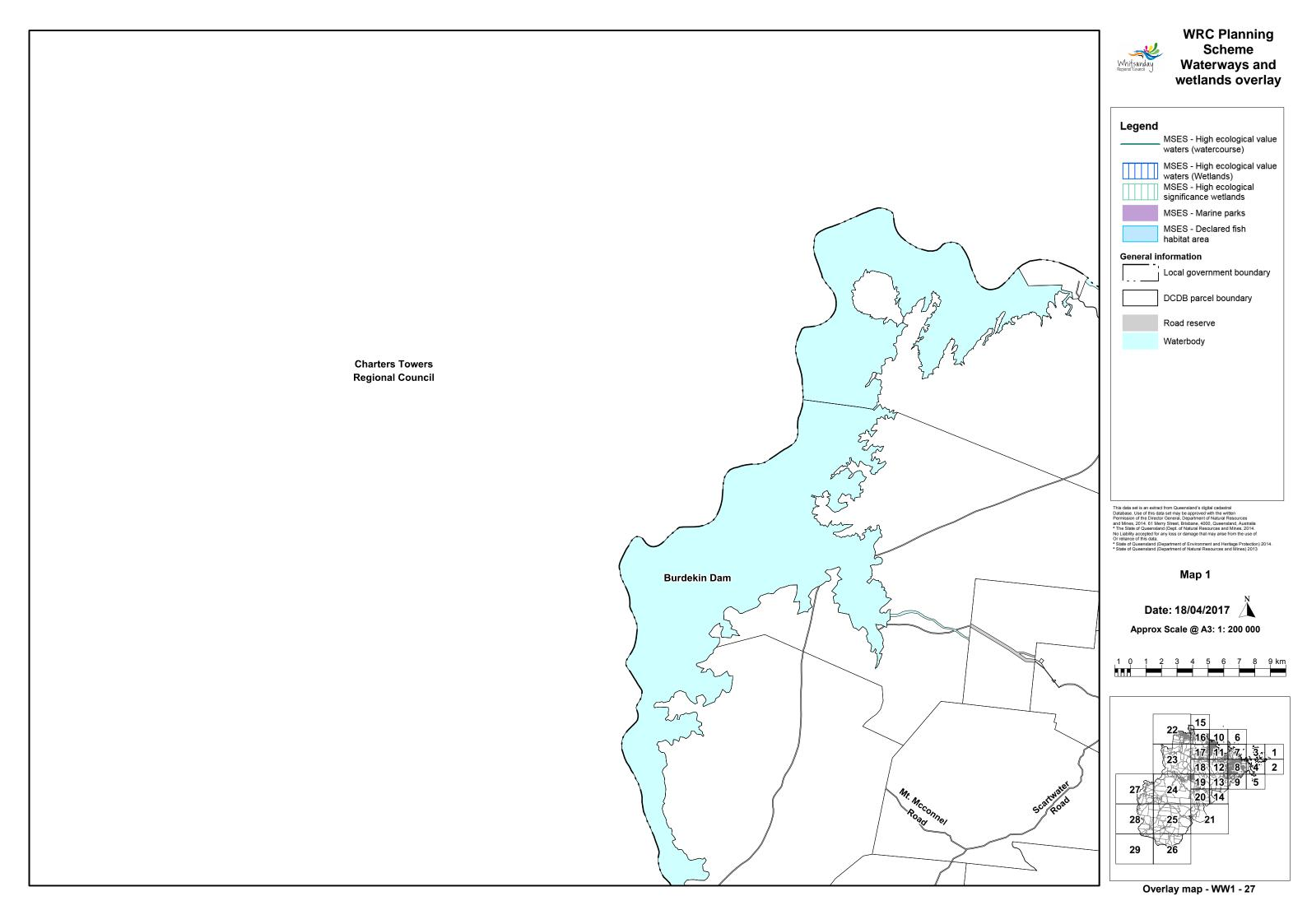
This data set is an extract from Queensland's digital cadastral Database. Use of this data set may be approved with the written Permission of the Director General, Department of Natural Resources and Mines, 2014. 61 Merry Street, Brisbane, 4000, Queensland, Australia * The State of Queensland (Department of Natural Resources and Mines, 2014. No Liability accepted for any loss or damage that may arise from the use of or relance of this data. * State of Queensland (Department of Environment and Heritage Protection) 2014. * State of Queensland (Department of Natural Resources and Mines) 2013

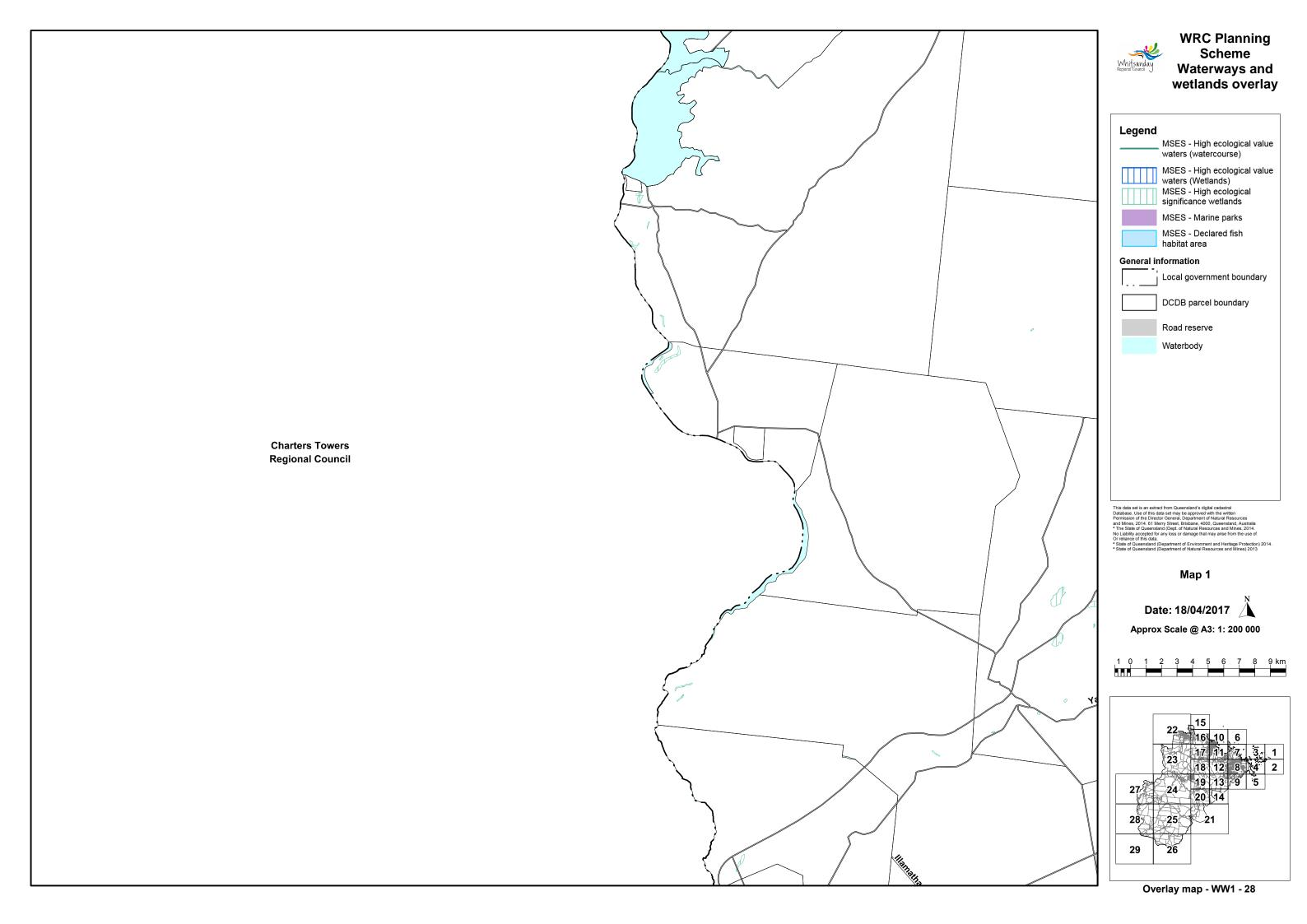
Map 1

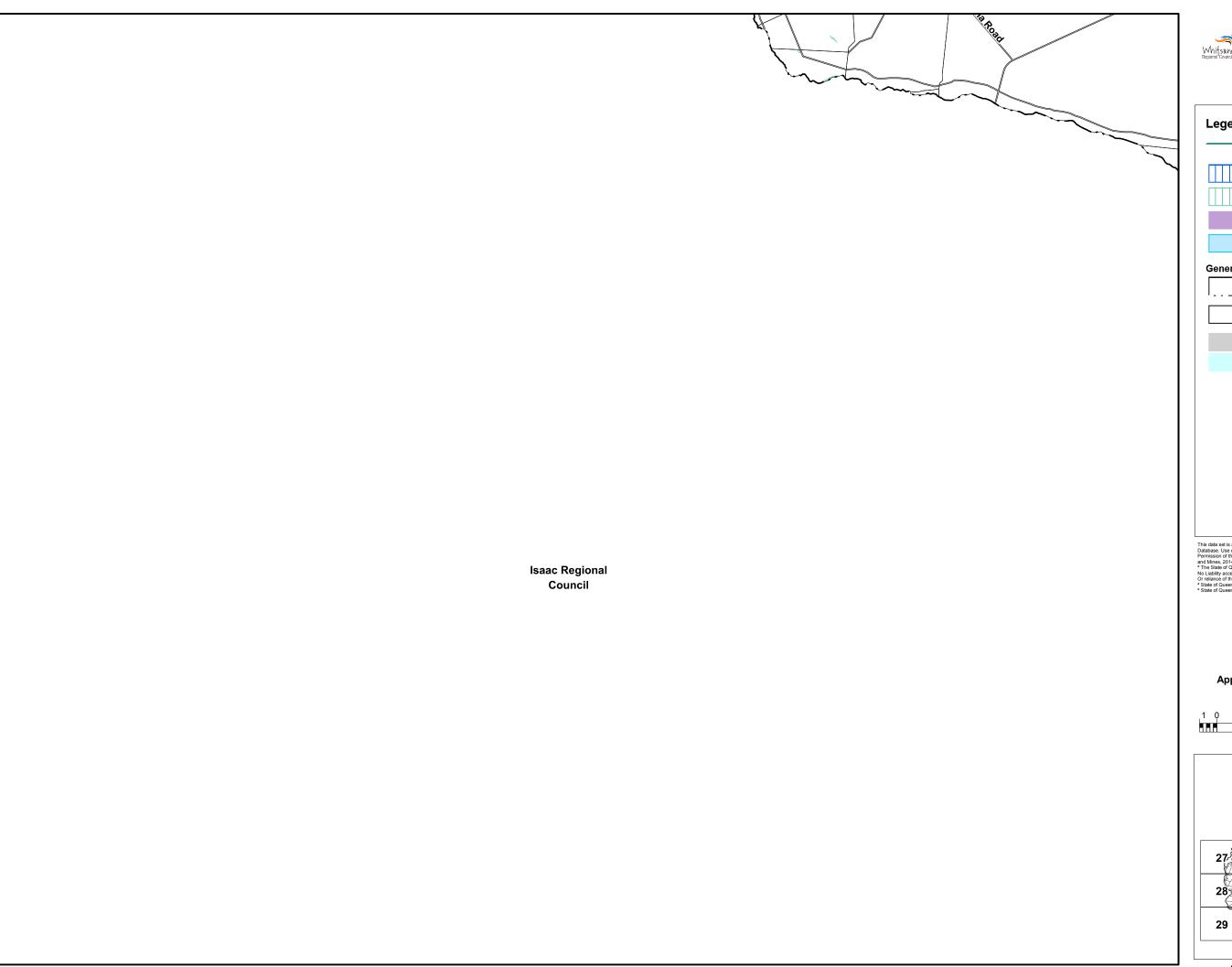
Date: 18/04/2017



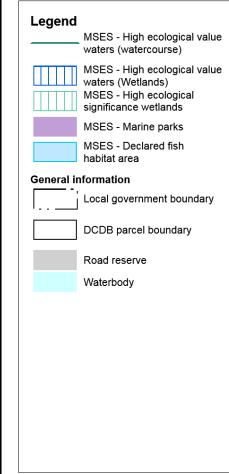
Overlay map - WW1 - 26









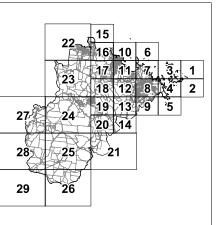


This data set is an extract from Queensland's digital cadastral Database. Use of this data set may be approved with the written Permission of the Director General, Department of Natural Resources and Mines, 2014. 61 Merry Street, Brisbane, 4000, Queensland, Australia * The State of Queensland (Dept. of Natural Resources and Mines, 2014. No Liability accepted for any loss or damage that may arise from the use of or relance of this data. * State of Queensland (Department of Environment and Heritage Protection) 2014. * State of Queensland (Department of Natural Resources and Mines) 2013

Map 1

Date: 18/04/2017





Overlay map - WW1 - 29