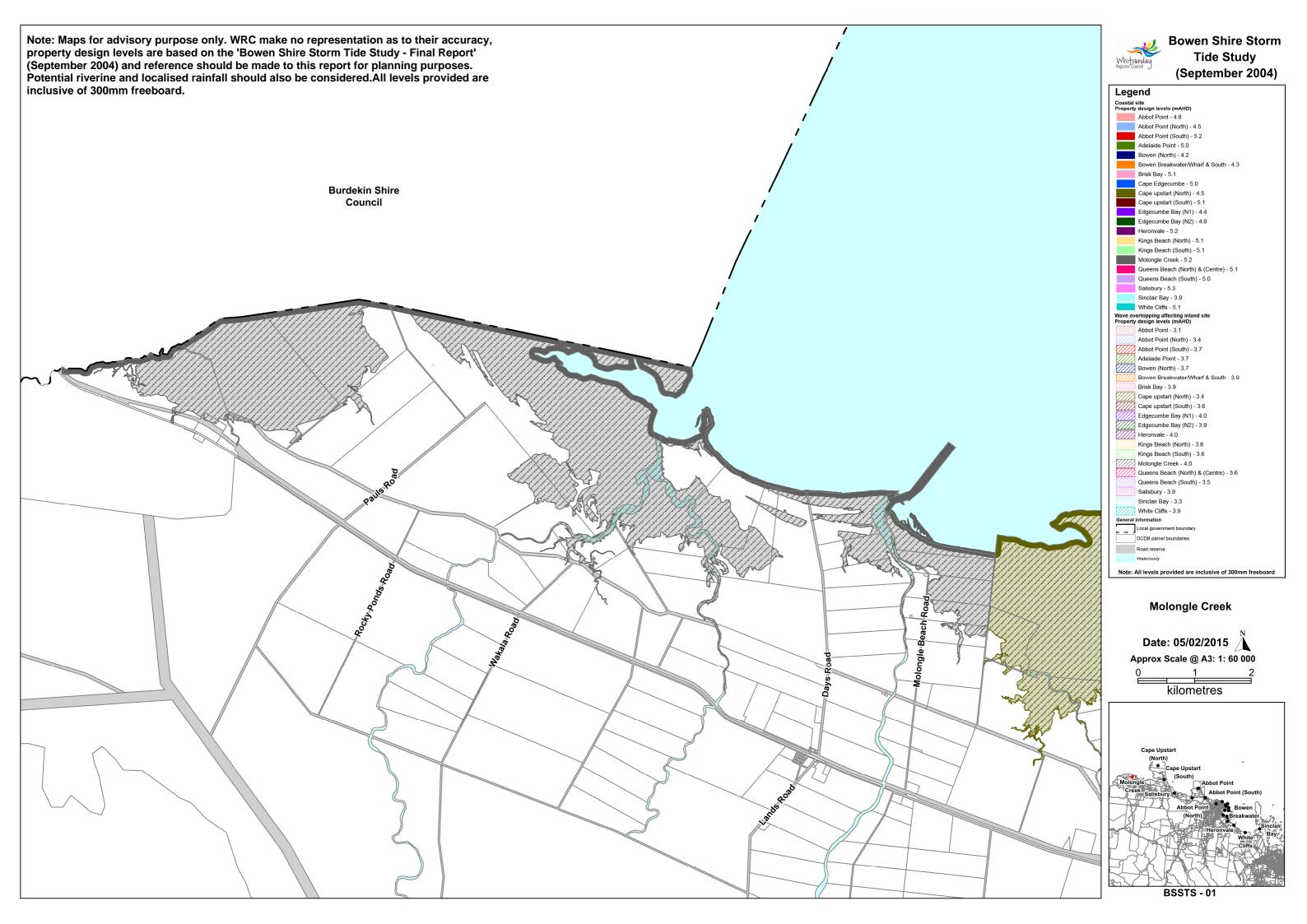
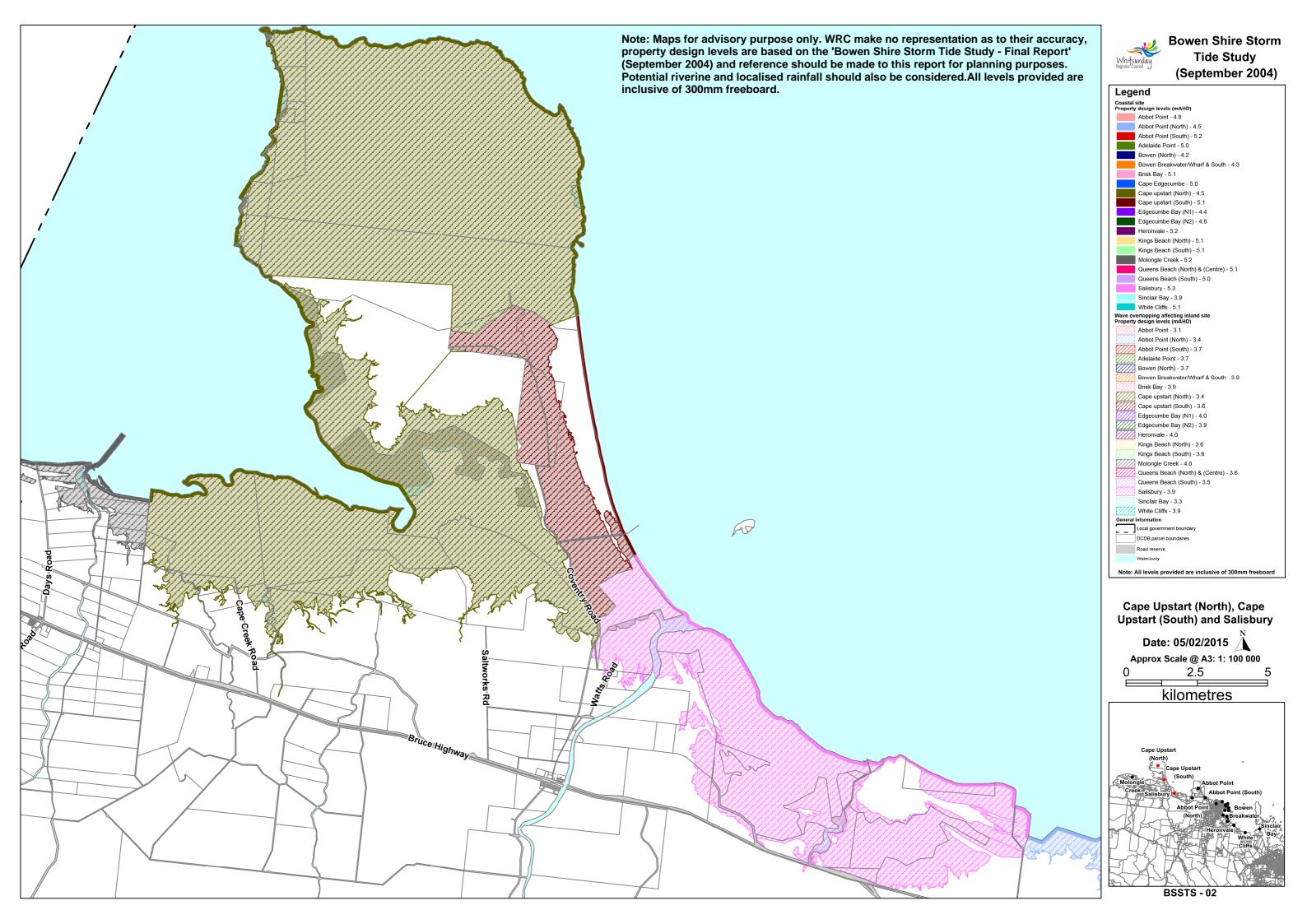
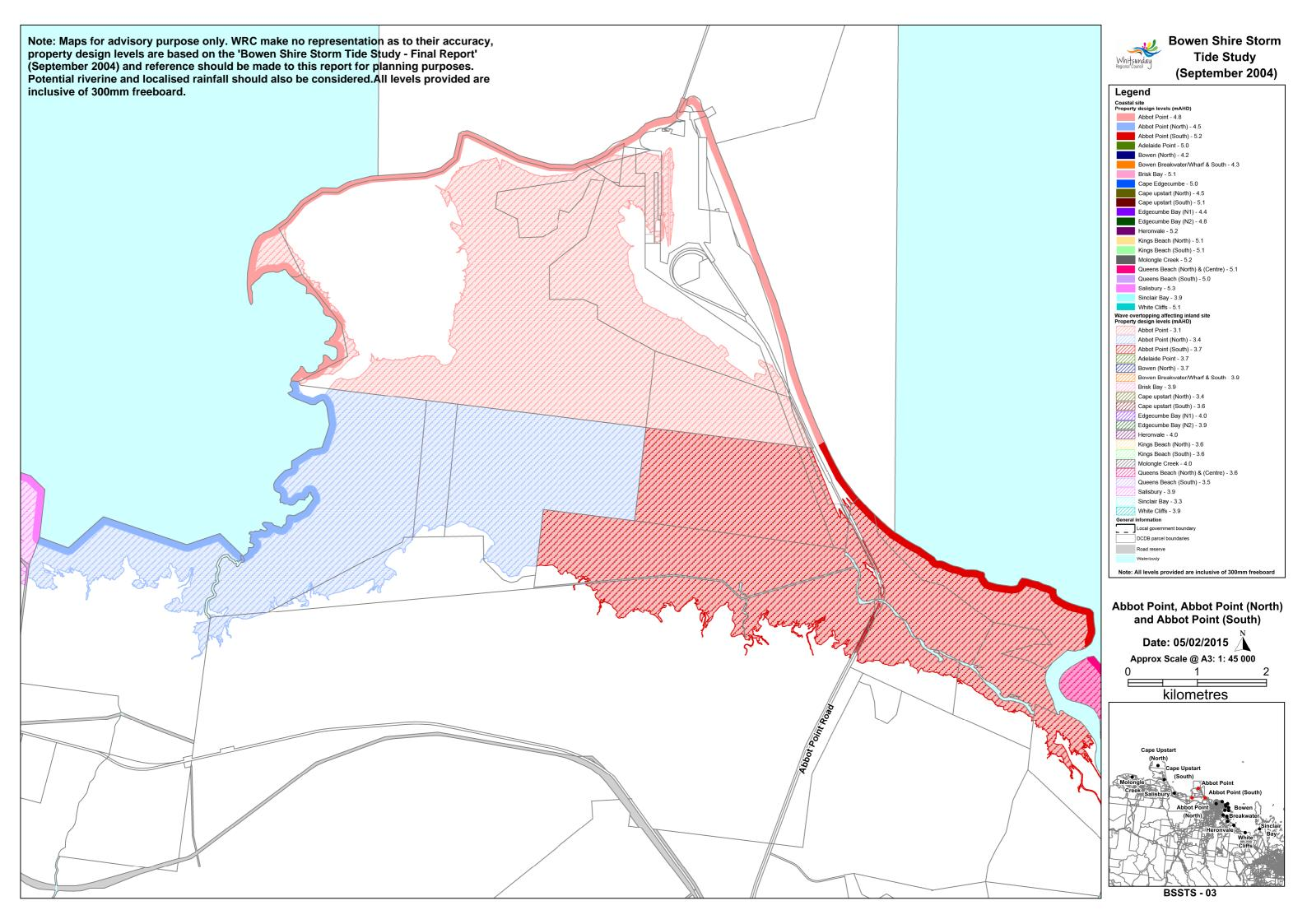
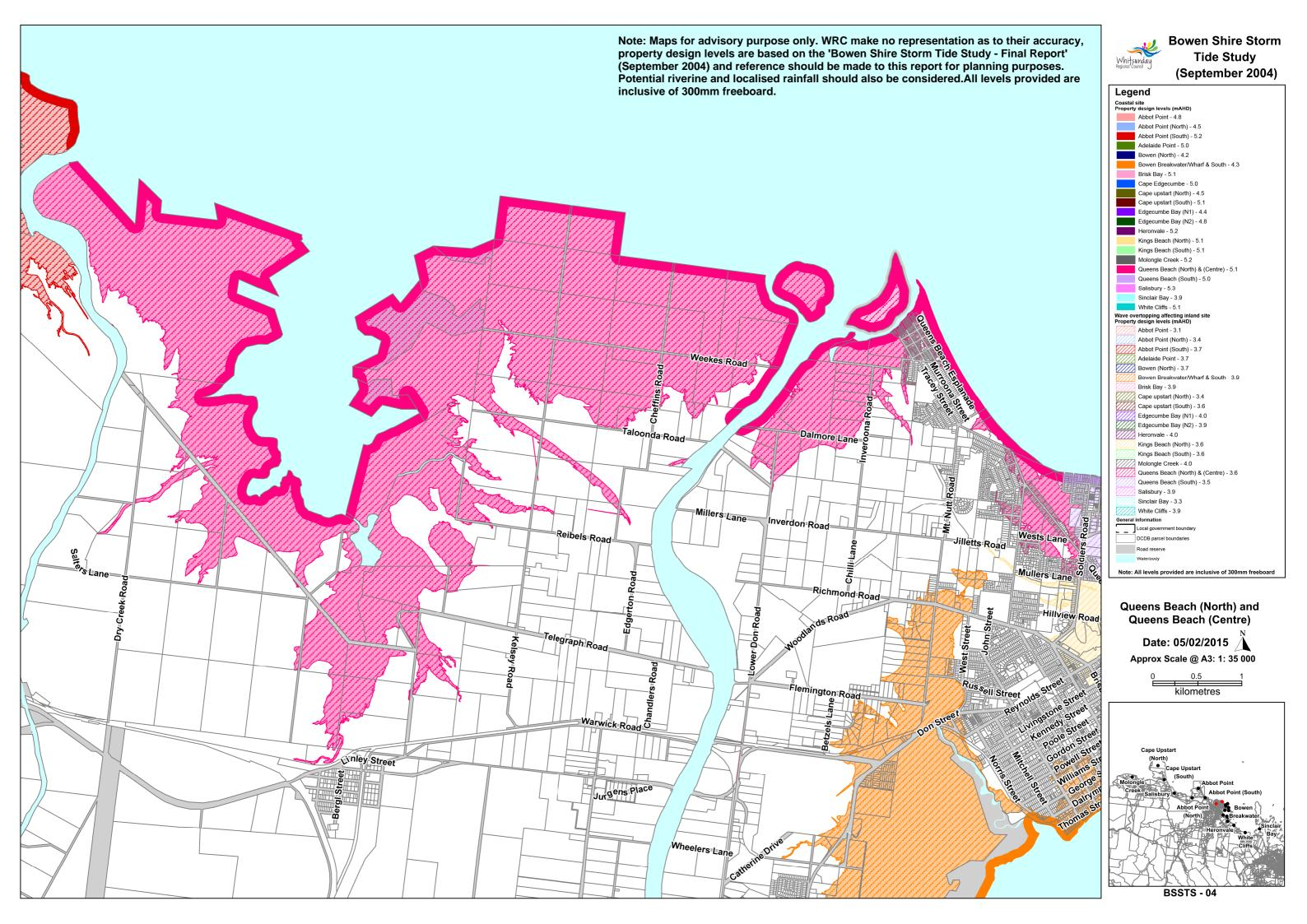
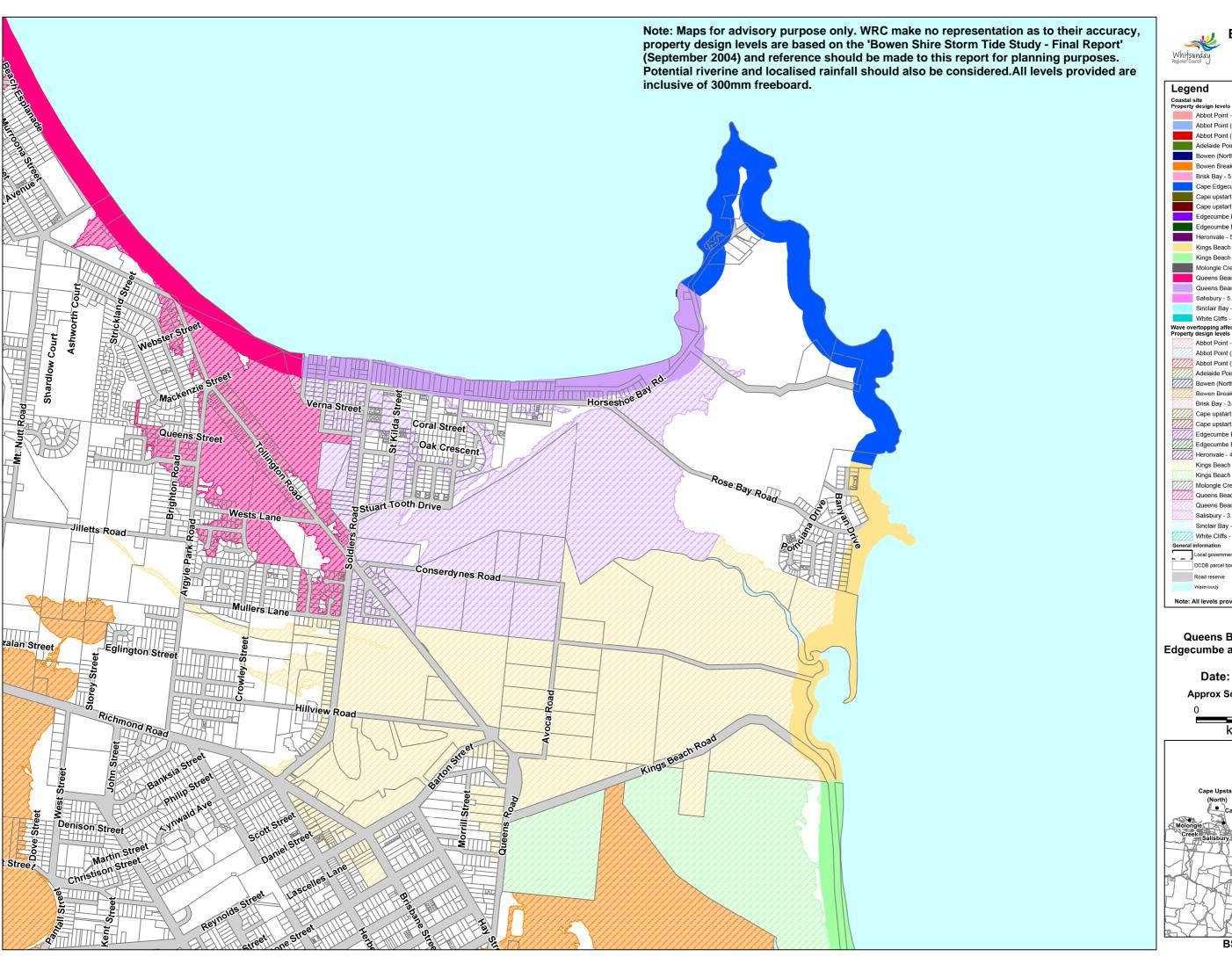
Note: Maps for advisory purpose only. WRC make no representation as to their accuracy, **Bowen Shire Storm** property design levels are based on the 'Bowen Shire Storm Tide Study – Final Report' **Tide Study** (September 2004) and reference should be made to this report for planning purposes. (September 2004) Potential riverine and localised rainfall should also be considered. All levels provided are Legend inclusive of 300mm freeboard. Abbot Point - 4.8 Abbot Point (North) - 4.5 Abbot Point (South) - 5.2 Adelaide Point - 5.0 Bowen (North) - 4.2 Bowen Breakwater/Wharf & South - 4.3 Brisk Bay - 5.1 Cape Edgecumbe - 5.0 Cape upstart (North) - 4.5 Cape upstart (South) - 5.1 Edgecumbe Bay (N1) - 4.4 Edgecumbe Bay (N2) - 4.8 Kings Beach (North) - 5.1 Kings Beach (South) - 5.1 Molongle Creek - 5.2 Queens Beach (North) & (Centre) - 5.1 Queens Beach (South) - 5.0 Salisbury - 5.3 Sinclair Bay - 3.9 White Cliffs - 5.1 Wave overtopping affecting inland site Property design levels (mAHD) Abbot Point - 3.1 Abbot Point (North) - 3.4 Abbot Point (South) - 3.7 Adelaide Point - 3.7 Bowen (North) - 3.7 Gumlu Bowen Breakwater/Wharf & South - 3.9 Brisk Bay - 3.9 Cape upstart (North) - 3.4 Cape upstart (South) - 3.6 Edgecumbe Bay (N1) - 4.0 Guthalungra Edgecumbe Bay (N2) - 3.9
Heronvale - 4.0 Kings Beach (North) - 3.6 Kings Beach (South) - 3.6 Molongle Creek - 4.0 Queens Beach Queens Beach (North) & (Centre) - 3.6 Queens Beach (South) - 3.5 Rose Bay Salisbury - 3.9 Bowen Sinclair Bay - 3.3 White Cliffs - 3.9 Merinda Local government bou DCDB parcel boundaries Mt Gordon Road reserve Note: All levels provided are inclusive of 300mm freeboard Hydeaway Bay Developmental Road Brisk Bay (Heronvale) Overview map Date: 05/02/2015 Approx Scale @ A3: 1: 330 000 kilometres **BSSTS - Overview**







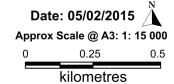


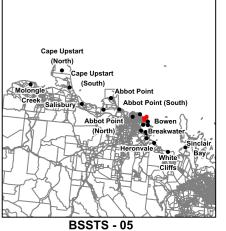


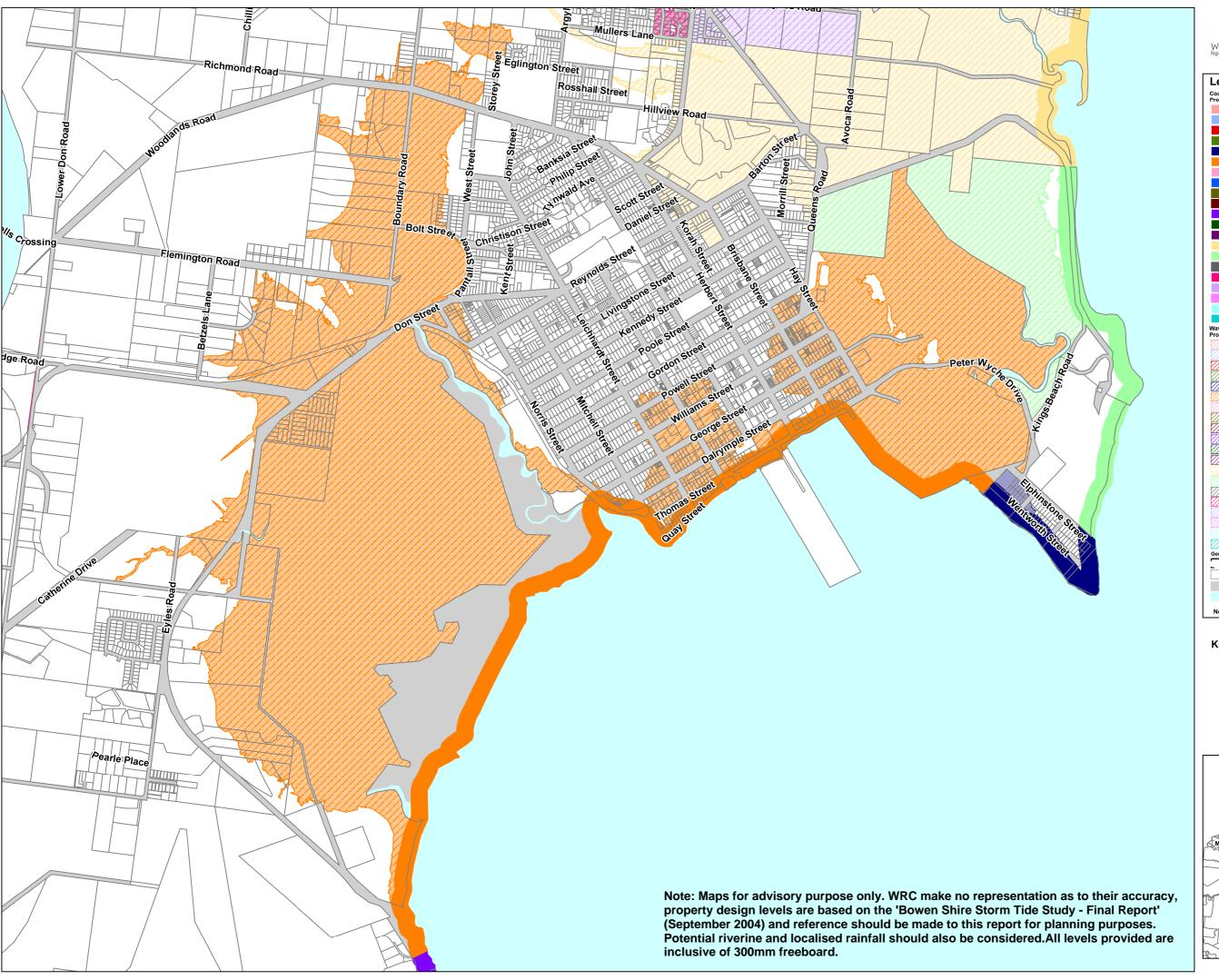
Bowen Shire Storm Tide Study (September 2004)



Queens Beach (South), Cape **Edgecumbe and Kings Beach (North)**









Bowen Shire Storm Tide Study (September 2004)

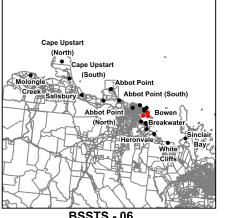


Kings Beach (South), Bowen (North) and Bowen (Breakwater, Wharf and South)

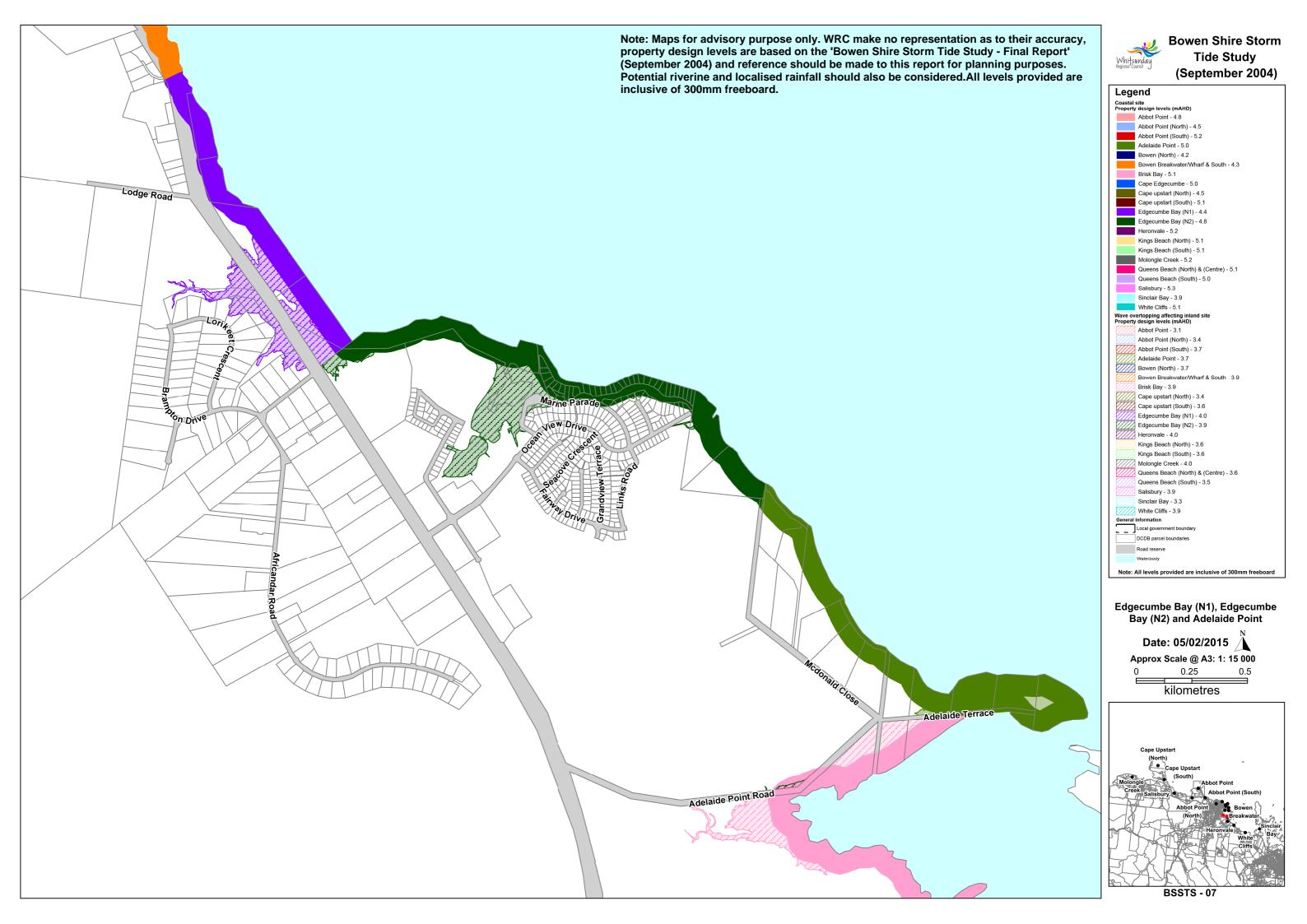
Date: 05/02/2015 Approx Scale @ A3: 1: 20 000

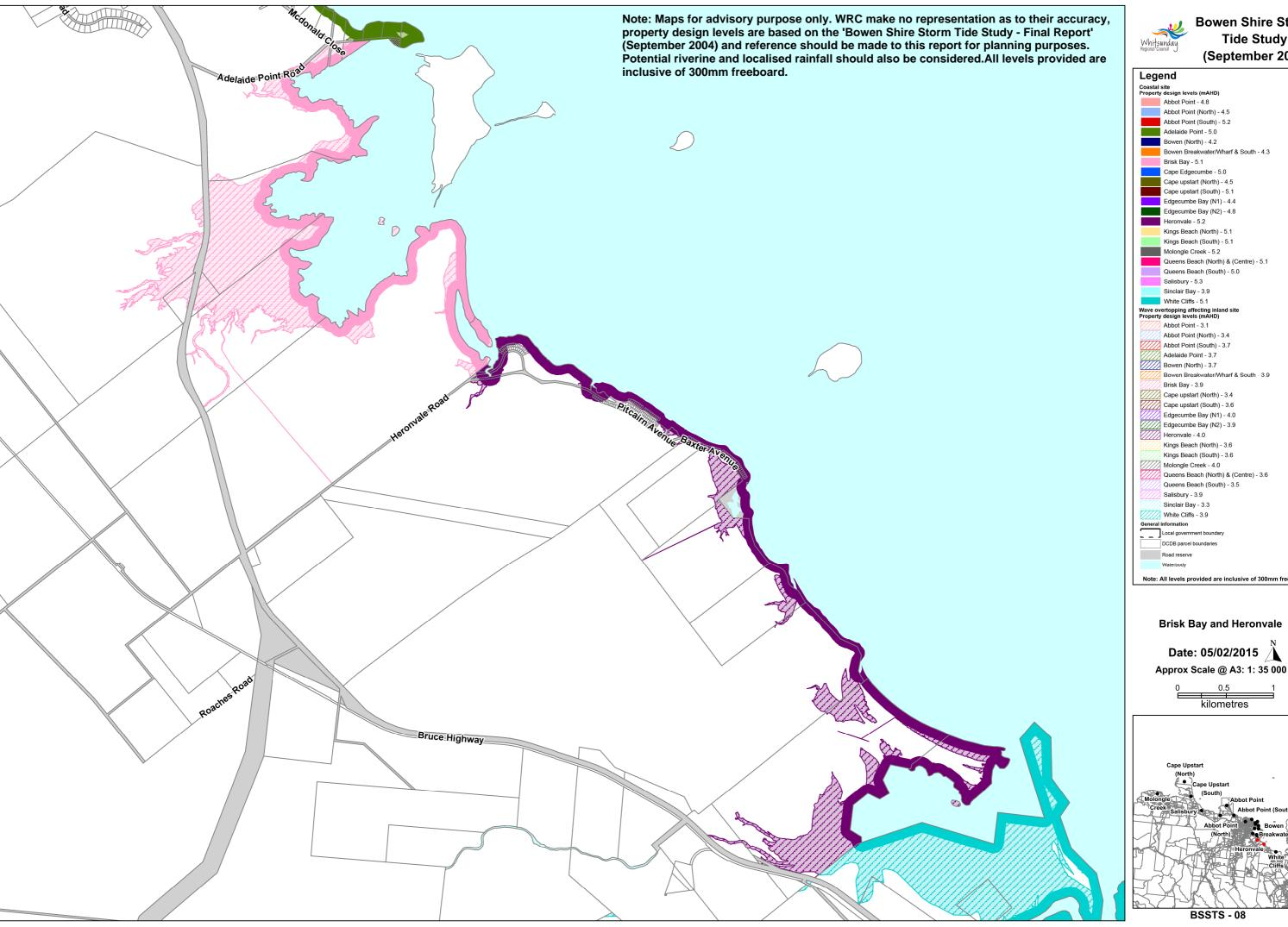
0.5

kilometres



BSSTS - 06





Bowen Shire Storm Tide Study (September 2004)

